## GENOA CHARTER TOWNSHIP PLANNING COMMISSION PUBLIC HEARING NOVEMBER 10, 2014 6:30 P.M. AGENDA

## CALL TO ORDER:

## PLEDGE OF ALLEGIANCE:

## APPROVAL OF AGENDA:

## CALL TO THE PUBLIC:

(Note: The Board reserves the right to not begin new business after 10:00 p.m.)

**OPEN PUBLIC HEARING #1**... Review of a sketch plan, special use, and environmental impact assessment for a proposed 6,000 sq ft baseball facility, located within an existing building at 7341 W. Grand River Avenue, Brighton, Michigan 48116, parcel # 4711-13-100-006. The request is petitioned by Batter Up Batting Cages, LLC.

## Planning Commission disposition of petition

- A. Recommendation of Special Use.
- B. Recommendation of Environmental Impact Assessment. (10-20-14)
- C. Recommendation of Sketch Plan. (10-20-14)

**OPEN PUBLIC HEARING #2**... Review of a site plan, environmental impact assessment, rezoning, and planned unit development amendment for a proposed 3,848 sq ft Red Olive Restaurant, located at 3838 E. Grand River Avenue, Howell, Michigan 48443, parcel # 4711-05-400-025. The request is petitioned by PKJJ, LLC.

## Planning Commission disposition of petition

- A. Recommendation regarding Rezoning from RCD to NR-PUD.
- B. Recommendation regarding PUD Agreement.
- C. Recommendation of Environmental Impact Assessment.
- D. Recommendation of Site Plan.

## Administrative Business:

- Staff report 2013 ZBA Annual Report
- Approval of October 27, 2014 Planning Commission meeting minutes
- Member discussion
- Adjournment



GENOA CHARTER TOWNSHIP APPLICATION Sketch Plan Review

## TO THE GENOA TOWNSHIP PLANNING COMMISSION:

APPLICANT NAME & ADDRESS: <u>Batter Up Batting Cages, LLC Abby Coper</u> If applicant is not the owner, a letter of Authorization from Property Owner is needed.
OWNER'S NAME & ADDRESS: Wendy Coppek
SITE ADDRESS: 7341 W. Grand River PARCEL #(s): 47/1-13-100-006
APPLICANT PHONE: (810) 227-31 03 W OWNER PHONE: (810) 227-2566 248 425-2917 C LOCATION AND BRIEF DESCRIPTION OF SITE: Cepper'S Property on
Grand River between Euler and Bendik roads.
BRIEF STATEMENT OF PROPOSED USE: Baseball training fauility.
THE FOLLOWING IMPROVEMENTS ARE PROPOSED: None. Tenant Shall
ocupythe currently vacant (quou s.f. retail building
without modification.
I HEREBY CERTIFY THAT ALL INFORMATION AND DATA ATTACHED TO AND MADE PART OF THIS APPLICATION IS TRUE AND ACCURATE TO THE BEST OF MY KNOWLEDGE AND BELIEF.
ADDRESS: 7341 W. Grand River attorney)
Contact Information - Review Letters and Correspondence shall be forwarded to the following:Abby CooperBatter upabby O criau.bi21.)LeppekofBatting (ages, LLCatNameBusiness AffiliationEmail Address
FEE EXCEEDANCE AGREEMENT         All sketch plans are allocated one (1) consultant review and one (1) Planning Commission meeting. If additional reviews or meetings are necessary, the applicant will be required to pay the actual incurred costs for the additional reviews. If applicable, additional review fee payment will be required concurrent with submittal for a Land Use Permit. By signing below, applicant indicates agreement and full understanding of this policy.         SIGNATURE:       DATE:
SIGNATURE: DATE: 10/17/14 PRINT NAME: Abby H-Codper PHONE: \$10-221-3103

# **REQUIRED SKETCH PLAN CONTENTS**

ŧ

Each sketch plan submitted to the Township Planning Commission shall be in accordance with the provisions of the Zoning Ordinance. No sketch plan shall be considered until reviewed by the Zoning Administrator. The following information shall be included in the sketch plan submittal packet:

SUBMITTED	NOT APPLICABLE	ITEM
		Application form and fee: A completed application form and payment of a \$1,200.00 non-refundable application fee.
$\checkmark$		Scale: The sketch plan should be drawn at an engineers scale
		Proof of ownership. See attached deed.
		Legal description of the property. See a traches deed and drawing.
		Property lines.
		Existing and proposed buildings and parking lots with dimensions and setbacks.
		Existing and proposed parking calculations.
$\checkmark$		Existing and proposed driveways.
		Existing and proposed signs. Batter up will put a parel on the easing pole sign and replace Lepper
$\checkmark$		Existing and proposed landscaping illustrated on a Retail Building plan and described in a plant list.
		Layout of proposed changes to utilities. Nove .
		Any proposed changes to grading, lighting, dumpsters, protected or landmark trees. $None$ .
		Architectural perspective or elevations of proposed changes to buildings. $None$ .
		Any other items requested by Township staff or the Planning Commission to assist in the review.
		Assessment.

Revised 07-24-2013, kasp



# GENOA CHARTER TOWNSHIP Special Land Use Application

This application **must** be accompanied by a site plan review application and the associated submittal requirements. (The Zoning Official may allow a less detailed sketch plan for a change in use.)

APPLICANT NAME & ADDRESS: Batte-Up Batting Cages LLC / Abby Caper Submit a letter of Authorization from Property Owner if application is signed by Acting Agent.
APPLICANT PHONE: (248) 425-2997 Cell EMAIL: abby @ criaw.biz
OWNER NAME & ADDRESS: Wendy Leppek
SITE ADDRESS: 7341 W. Grand R. Ver PARCEL #(s): 4711-13-100-006
OWNER PHONE: (810) 227 - 2566 EMAIL: Same
Location and brief description of site and surroundings: Batter Up will be occupying the former English Gardens
building on the Lepper Landscapes property (6,000 s.F.
on Grand River between Eviler and Bendix roads.
Proposed Use:
Baseball training facility.

Describe how your request meets the Zoning Ordinance General Review Standards (section 19.03):

a. Describe how the use will be compatible and in accordance with the goals, objectives, and policies of the Genoa Township Comprehensive Plan and subarea plans, and will promote the Statement of Purpose of the zoning district in which the use is proposed.

The property use	and Zoning is the same as the master plan's	
furre and use	(general connercial). It is permitted and planed	
for both now	and into the future.	

b. Describe how the use will be designed, constructed, operated, and maintained to be compatible with, and not significantly alter, the existing or intended character of the general vicinity.

The area currently houses a variety of retail, service, and recreational uses including co-tenant Lepper Cand scopes and relighboring indoor recreational facilities Pollerana+242. Across the street is a party-time renter. other varieties a use include medical, housing retail, car rento L., and Insurnal, as intended for

All are currently	inplace and have served	prior accupants, and
existing occupants	of the poperty well.	

c. How will the use be served adequately by essential public facilities and services such as highways, streets, police and fire protection, drainage structures, water and sewage facilities, refuse disposal and schools?

d. Will the use involve any uses, activities, processes, or materials potentially detrimental to the natural environment, public health, safety, or welfare by reason of excessive production of traffic, noise, vibration, smoke, fumes, odors, glare, or other such nuisance? If so, how will the impacts be mitigated?

NO. e. Does the use have specific criteria as listed in the Zoning Ordinance (sections 3.03.02, 7.02.02, & 8.02.02)? If so, describe how the criteria are met. 7. 02. 02 (S) requires that the building not be within 100 feet of any residentice dismit/USE and that all a convities for the propaged use be done indoors. Both are met with the indoor planned use + location He facility - fronting grand river on 7+ acre parcelin GCD. I HEREBY CERTIFY THAT ALL INFORMATION AND DATA ATTACHED TO AND MADE PART OF THIS APPLICATION ARE TRUE AND ACCURATE TO THE BEST OF MY KNOWLEDGE AND BELIEF. I AGREE TO DESIGN, CONSTRUCT AND OPERATE, AND MAINTAIN THESE PREMISES AND THE BUILDINGS, STRUCTURES, AND FACILITIES WHICH ARE GOVERNED BY THIS PERMIT IN ACCORDANCE WITH THE STATED REQUIREMENTS OF THE GENOA TOWNSHIP ZONING ORDINANCE, AND SUCH ADDITIONAL LIMITS AND SAFEGUARDS AS MAY BE MADE A PART OF THIS PERMIT. STATES THAT THEY ARE THE Wendy Lepper THE UNDERSIGNED FREE OWNER OF THE PROPERTY OF PROPERTIES DESCRIBED ABOVE AND MAKES APPLICATION FOR THIS SPECIAL LAND USE PERMIT. BY Grand River, Brighton MI 48114 ADDRESS: Contact Information - Review Letters and Correspondence shall be forwarded to the following: of Batter Vp Batting Cages at Obby @ Crlaw.biz DOCK Business Affiliation UC Email Kleppek 97 Byahow.com Name FEE EXCEEDANCE AGREEMENT As stated on the site plan review fee schedule, all site plans are allocated two (2) consultant reviews and one (1) Planning Commission meeting. If additional reviews or meetings are necessary, the applicant will be required to pay the actual incurred costs for the additional reviews. If applicable, additional review fee payment will be required concurrent with submittal to the Township Board. By signing below, applicant indicates agreement and full understanding of this policy.

Couper PHONE: 810-227-3103

SIGNATURE:

PRINT NAME: Abby

\_\_\_\_DATE: 10/17/14

From: Ron Akers Sent: Tuesday, November 04, 2014 2:29 PM To: Kelly VanMarter Subject: RE: Leppek

#### Kelly,

There is a fertility clinic located on Genoa Business Park Dr. which during specific times of the month houses human embryos used for in vitro fertilization. These embryos are very sensitive to their exterior environment and exposure to environmental toxicants such as smoke can kill them. According to Dr. April Gago who runs the clinic, the building has air filtration equipment to filter out environmental toxicants in order to attempt to prevent this from occurring, but it is not 100% effective during periods where there is a substantial amount of smoke. I received a complaint from Dr. Gago around early October. Dr. Gago had explained that substantial amounts of smoke were coming from the Leppeck property. Upon inspection I spoke with Dr. Gago. She had indicated that she had spoken with the owners of the Leppeck property in order to work out a schedule in which they could do open burning when the clinic did not have embryos. Dr. Gago had indicated despite this agreement there was burning occurring during the specified time periods. Upon investigation it was determined that the smoke that was present on that day was not coming from the Leppeck property, but the property to the north of the Leppeck property on Euler Road. Since this interaction I have received no further complaints. Please let me know if you or the Planning Commission members have any further questions.

Thanks,





From: Kelly VanMarter Sent: Tuesday, November 04, 2014 12:09 PM To: Ron Akers Subject: Leppek

Ron,

We have a case going before the Planning Commission for a batting cage facility to go into the former Leppek/English Garden's facility. I know you have taken a complaint from the medical office building located east of the site that occasionally open burning occurs on or near the Leppek property which could potentially cause injury to the work performed by the fertility center within the office building. Could you put together a brief summary of the complaint so that I can make the Planning Commission aware of the issue. Email is fine.

## Thank you!

Kelly VanMarter, AICP Assistant Township Manager/Community Development Director





November 4, 2014

Planning Commission Genoa Township 2911 Dorr Road Brighton, Michigan 48116

Attention:	Kelly VanMarter, AICP
	Assistant Township Manager/Community Development Director
Subject:	Batter Up Batting Cages – Special Land Use and Site Plan Review #1
Location:	7341 West Grand River – north side of Grand River, between Euler and Bendix
Zoning:	GCD General Commercial District

Dear Commissioners:

At the Township's request, we have reviewed the site plan (most recently dated 8/14/1998; with hand written date 10/20/2014) requesting special land use approval for a new batting cage facility within an existing building.

The site contains several buildings and outdoor storage areas, while the proposed use will be within the 6,000 square foot building noted as the "store" within the Leppek Landscaping property. The site is zoned GCD, while surrounding zoning designations include OSD, NR-PUD, MHPD and IND. We have reviewed the proposal in accordance with the applicable provisions of the Genoa Township Zoning Ordinance and Master Plan.

#### A. Summary

- 1. The special land use standards of Article 19 are generally met, although any issues raised by the Township Engineer or Brighton Area Fire Department must be addressed and/or properly mitigated.
- 2. The specific use standards for an indoor recreational facility are met.
- 3. The quality of the site plan is rather poor with a lack of details necessary for a thorough site plan review.
- 4. The proposed use will occupy only a portion of the site and it is unclear what will occur with the remainder of the site.
- 5. Existing parking is adequate for the proposed use; however, issues could arise depending on what is to occur with the remainder of the site.
- 6. The Township may wish to request additional details to determine whether site improvements are warranted for elements such as landscaping, waste receptacles and lighting.
- 7. Details are needed for the proposed signage.

Genoa Township Planning Commission Batter Up Batting Cages Special Land Use and Site Plan Review #1 Page 2



Aerial view of site and surroundings (looking north)

## B. Proposal

The applicant requests special land use and site plan review/approval for a new indoor batting cage facility within an existing building. Indoor recreation is allowed in the GCD with special land use approval. Such uses are also subject to the requirements of Section 7.02.02(s).

## C. Special Land Use Review

Section 19.03 of the Zoning Ordinance identifies the following review criteria for Special Land Uses:

1. Master Plan. The Township Master Plan and Future Land Use map identify the site as General Commercial, which is intended for "business which serve the requirements of the community at large including Genoa Township, Howell, Brighton, and pass-by traffic along Grand River Avenue."

Given this description, the proposed use is consistent with the Master Plan.

- **2. Compatibility.** This area of the Township contains a variety of uses, including public, office, commercial and industrial. There is also another indoor recreational facility west of the site. The inclusion of another indoor recreational facility is generally consistent with the established uses in this area.
- **3. Public Facilities and Services.** Given the developed nature of the area and access off of the main roadway through the Township, we anticipate that necessary facilities and services are in place for the proposed development. However, we defer to the Township Engineer and Brighton Area Fire Department for specific comments under this criterion.

- **4. Impacts.** Given the nature of existing and planned uses for the area, the proposal is not expected to create any adverse impacts on surrounding properties or roadways.
- **5. Mitigation.** The Township may require mitigation necessary to limit or alleviate any potential adverse impacts as a result of the proposal. Any comments provided from an engineering or public safety perspective should be addressed as part of this criterion.

#### D. Specific Use Requirements

Indoor recreational uses in the GCD are subject to the requirements of Section 7.02.02(s) as follows:

# 1. The principal and accessory buildings and structures shall not be located within one-hundred (100) feet of any residential district or permitted use.

The existing building proposed to house the indoor recreation facility complies with this standard.

#### 2. All uses shall be conducted completely within a fully enclosed building.

As described in the submittal, the proposed batting cage facility will take place entirely within the existing 6,000 square foot building.

#### E. Site Plan Review

1. General Comments. The submittal is a reproduction of a plan that originally dates back to 1997, with numerous revisions in the time since (many of which are hand drawn). The quality of the plan is relatively poor and it is lacking in details for common site plan review elements, such as parking, lighting and landscaping.

The request for a new special land use on a previously developed site provides the Township with an opportunity to require site improvements that would bring the property into or closer to compliance with current standards. Based on the quality of the plan, it is difficult to determine where deficiencies may exist and where improvements or upgrades may be warranted.

Additionally, it is unclear what impact (if any) the proposal has on the remainder of the site. Specifically, there are several other buildings and outdoor areas with no indication of what will occur in those spaces – will they remain in use, be demolished or are other uses/businesses are expected to occupy those areas?

- 2. Dimensional Requirements. There are no external site or building modifications proposed at this time.
- **3.** Building Materials and Design. As noted above, no exterior building modifications are proposed at this time.
- 4. Parking and Vehicular Circulation. The Ordinance does not contain a parking requirement specific to this type of use. There are separate requirements for indoor and outdoor recreation, with a specific mention of batting cages under outdoor recreation.

Use of the indoor requirement results in the need for 26 spaces, while the outdoor standard requires only 6 spaces.

The Impact Assessment notes that expected usage will be up to 18 people at a time, with the potential for some overlap near the end of one session and the beginning of another. The Assessment states there are 74 existing parking spaces, which should be more than adequate for the proposed use.

However, parking could become an issue depending on what is to occur (if anything) with the remainder of the site (see questions posed under item #1 above).

- 5. Pedestrian and Vehicular Circulation. There are no modifications proposed to pedestrian or vehicular circulation.
- 6. Loading. Section 14.08 requires loading spaces "for each use involving the receipt or distribution of goods." Given the nature of the proposed use, we do not feel a loading space is necessary for that particular business.
- **7.** Landscaping. The site plan does not identify existing or proposed landscaping. The Township may wish to address any deficiencies as part of this review process.
- 8. Waste Receptacle and Enclosure. The site plan includes an enclosure detail, but we are unable to identify the waste receptacle location on the site plan itself or determine whether it complies with current standards. The Township may wish to address any inconsistencies with current standards as part of this review process.
- **9.** Exterior Lighting. The site plan appears to identify existing light poles in the front parking lot area; however, no details are provided. Similar to the statements above, the Township may wish to address any inconsistencies with current lighting standards as part of this review process.
- **10. Signs.** The submittal includes a photo rendering of a proposed wall sign above the building entrance; however, no details are provided. The site also contains an existing ground sign in the front yard with no indication of whether that sign is to remain or be modified. Details of proposed signage must be provided and the applicant must obtain a sign permit prior to installation of any new signage.
- **11. Impact Assessment.** The submittal includes an Impact Assessment (dated 10/20/14). In summary, the Assessment notes that the project is not expected to adversely impact natural features, public services/utilities, surrounding land uses or traffic.

Should you have any questions concerning this matter, please do not hesitate to contact our office. I can be reached by phone at (248) 586-0505, or via e-mail at <u>borden@lslplanning.com</u>.

Sincerely, LSL PLANNING, INC.

Brian V. Borden, AICP Senior Planner



October 31, 2014

Ms. Kelly Van Marter Genoa Township 2911 Dorr Road Brighton, MI 48116

#### Re: Batter Up Batting Cages - Sketch Plan Review

Dear Ms. Van Marter:

We have reviewed the sketch plan submittal from Batter Up Batting Cages LLC, dated October 20, 2014. The petitioner is proposing to establish an indoor baseball/softball training facility inside the former English Gardens, a 6,000 sft retail space located at 7341 W. Grand River Avenue. There are no planned changes to the site grading, drainage or sewer and water service for this property. The petitioner has also filed a special land use application to allow for the athletic training facility to be permitted in the currently zoned GCD (General Commercial District). Tetra Tech has reviewed the documents and offers the following comments for consideration by the planning commission:

#### SUMMARY

1. The site has municipal water and sanitary sewer leads on the southeast side of the drive. These should be extended to the building and applicable connection fees collected as a condition of site plan approval. Site plan submitted is from 1999 with hand-drawn additions, which pre-dates the installation of public water and sewer.

The Township Utilities Department indicated that the building is not connected, or if so, is not in the utility billing system. Given the utilities are within 200 feet of the building, the Township can mandate connection to the sanitary sewer system. The public utility connections should be a condition to approving the site plan application. The special use permit application does not conflict with the surrounding area. The petitioner should revise the site plan to indicate the utility connections and resubmit the site plan prior to Township Board approval.

Please call if you have any questions.

Sincerely Gary J. Markstrom, P.E.

Unit Vice President

copy: Abby Cooper, Cooper Riesterer, PLC

Joseph C. Siwek, P.E. Project Engineer

**BRIGHTON AREA FIRE AUTHORITY** 



615 W. Grand River Ave. Brighton, MI 48116 o: 810-229-6640 f: 810-229-1619

October 29, 2014

Kelly VanMarter Genoa Township 2911 Dorr Road Brighton, MI 48116

RE: Batter Up Baseball 7341 W. Grand River Site Plan Review

Dear Kelly:

The Brighton Area Fire Authority has reviewed the above mentioned site plan. The plans were received for review on October 20, 2014 and the drawings are dated September 15, 1997 with latest revisions dated January 17, 2008. The project is based on an existing 6,000 square foot building that is currently vacant, but designed for mercantile use. The plan review is based on the requirements of the International Fire Code (IFC) 2012 edition.

\*\*\*The building requires a change of use from a mercantile to assembly occupancy. The Brighton Area Fire Authority has met with the applicant regarding the intended use of the space and held informal discussion regarding fire code concerns and site requirements that may arise with the change of use. Regarding the building code requirements, the applicant has been directed to their design professional and the building official regarding the change of use and building renovation. The change of use has the potential to significantly affect the site plan requirements.

- 1. The requirement for a fire protection lead will be determined following the change of use and occupant load determination.
- 2. All construction required for the change of use will require plan submittal and permit. Future project submittals shall include the address and street name of the project in the title block.

#### IFC 105.4.2

3. The building shall include the building address on the building. The address shall be a <u>minimum of 6"</u> high letters of contrasting colors and be clearly visible from the street. The location and size shall be verified prior to installation.

IFC 505.1

4. The location of a key box (Knox Box) shall be indicated on future submittals. The Knox box will be located adjacent to the front door of the structure.

#### IFC 506.1

5. Provide names, addresses, phone numbers, emails of owner or owner's agent, contractor, architect, on-site project supervisor.

Additional comments will be given during the building plan review process (specific to the building plans and occupancy). If you have any questions about the comments on this plan review please contact me at 810-229-6640.

Cordially,





October 29, 2014 Page 2 Batter Up 7341 W. Grand River Site Plan Review



Capt. Rick Boisvert Fire Inspector

## GENOA CHARTER TOWNSHIP PLANNING COMMISSION NOTICE OF PUBLIC HEARING NOVEMBER 10, 2014 6:30 P.M.

1

1

The Genoa Township Planning Commission will hold a public hearing at 6:30 p.m. on November 10, 2014 requesting recommendation of the following:

OPEN PUBLIC HEARING #1... Review of a site plan, environmental impact assessment, rezoning, and planned unit development amendment for a proposed 3,848 sq ft Red Olive Restaurant. The property in question is located at 3838 E. Grand River Avenue, Howell, Michigan 48443. The request is petitioned by PKJJ, LLC.

OPEN PUBLIC HEARING #2... Review of a sketch plan, special use, and environmental impact assessment for a proposed 6,000 sq ft baseball facility, located within an existing building at 7341 W. Grand River Avenue, Brighton, Michigan 48116. The request is petitioned by Batter Up Batting Cages, LLC.

Review of a sketch plan, special use, and environmental impact assessment for a proposed 6,000 sq ft baseball facility, located within an existing building at 7341 W. Grand River Avenue, Brighton, Michigan 48116. The request is petitioned by Batter Up Batting Cages, LLC.

Please address any written comments to the Genoa Township Planning Commission at 2911 Dorr Rd, Brighton, MI 48116 or via email at kathryn@genoa.org. All materials relating to this request are available for public inspection at the Genoa Township Hall prior to the hearing.

Genoa Township will provide necessary reasonable auxiliary aides and services to individuals with disabilities who are planning to attend. Please contact the Genoa Township Hall at (810) 227-5225 in advance of the meeting if you need assistance.

(10-26-2014 DAILY 218007)

22



2911 Dorr Road Brighton, MI 48116 810.227.5225 810.227.3420 fax genoa.org

October 20, 2014

To Whom It May Concern:

There will be a hearing for a rezoning in your general vicinity on Monday, November 10 at 6:30 p.m. at Genoa Township Hall, located at 2911 Dorr Road, Brighton, Michigan.

The property in question is located at the former Leppek Nursery / English Gardens site, 7341 W. Grand River Avenue, Brighton, Michigan 48116. The sketch plan, special use, and environmental impact assessment have been requested for a proposed 6,000 sq ft baseball facility. The request is petitioned by Batter Up Batting Cages, LLC.

Materials relating to this request are available for public inspection at the Genoa Township Hall during regular business hours. If you have any questions or objections in this regard, please be present at the public hearing noted above. Written comments may be addressed to the Planning Commission.

Genoa Township will provide necessary reasonable auxiliary aides and services to individuals with disabilities who are planning to attend. Please contact the Genoa Township Hall at (810) 227-5225 in advance of the meeting if you need assistance.

Sincerely,

Kelly VanMarter Assistant Township Manager / Community Development Director KKV/kp

SUPERVISOR

Gary T. McCririe

**CLERK** Paulette A. Skolarus

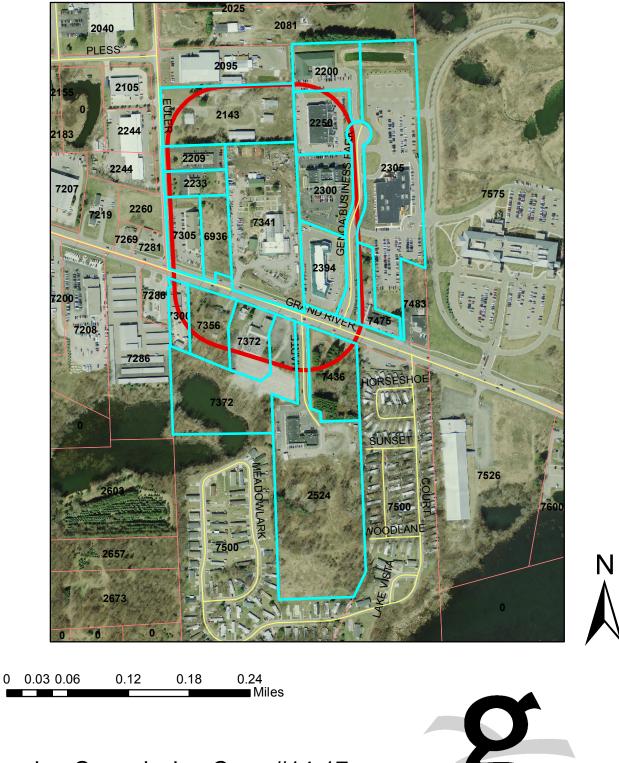
TREASURER Robin L. Hunt

MANAGER Michael C. Archinal

TRUSTEES

H. James Mortensen Jean W. Ledford Todd W. Smith Linda Rowell

# 300-Foot Buffer for Noticing



Planning Commission Case #14-17 Applicant: Batter Up Batting Cages, LLC Parcel: 11-13-100-006 Meeting Date: November 10, 2014 S S ENOA township



Catherine A. Riesterer cathy@crlaw.biz Abby H. Cooper abby@crlaw.biz

Briar Siljander briar@crlaw.biz

October 20, 2014

## **IMPACT ASSESSMENT FOR BATTER UP BATTING CAGES, LLC**

- 1. <u>Preparers</u>: Abby Cooper, attorney for property owner Wendy Leppek, current property tenant Leppek Landscapes, LLC, and member/attorney for Batter Up Batting Cages. Kory Leppek, owner of Leppek Landscapes and Batter Up Batting Cages, LLC.
- 2. <u>Location</u>: The project site is 7341 W. Grand River, Brighton. The proposed new use will be located in the 6,000 square foot retail building on the Leppek Landscape site, next to the red barn. See attached photos and aerial photograph (excerpts from March 2013 appraisal done on the property).
- 3. Impact on Natural Features: None. There will be no changes to the building or site.
- 4. Impact on Stormwater Management. None. There will be no changes to the building or site.
- 5. Impact on Surrounding Land Uses. The proposed use of the building is indoor recreation (baseball and softball training). This use is consistent with the development of the surrounding area that currently includes three other indoor recreational facilities as close neighbors (242 Community Church, Rollerama, and The Well). There are no proposed changes to the building that will create air pollution that would negatively impact adjacent properties. There will be no exterior changes done to the existing building. The light and noise produced by the proposed use will be consistent with typical commercial operations and less than the former use of the existing building. Exterior lighting remains the same as it has been. Parking remains the same, and will continue to be a less dense use than the former retail facility. There will no substances other than exhaust air from bathroom fans and recreation space into the atmosphere. All site lighting will be directed towards the interior of the site as it exists currently. The proposed change of use will not create a significant amount of waste. There are no compliance concerns with any of the standards listed in Zoning Ordinance sect. 13.05 (smoke, airborne solids, odor, gases, vibration, noise, glare, underground storage tanks, hazardous materials).

Expected business hours will be from 9:00 AM to 9:00 PM, with peak use hours from 3:00 PM to 9:00 PM, seven days a week. The busy season for this use is November through March when it is too cold to play baseball outside.

6. <u>Impact on Public Facilities and Services</u>. There will be approximately 2 employees on site at peak hours and 1 during non-peak hours. There will be 3 batting/pitching cages, and a small



October 20, 2014 Page 2

sales area for informational purpose. We anticipate groups of 3 at each batting cage, which would total 18 patrons using the facility at a time. There will be an arrival and departure overlap that will occupy a portion of the parking lot which has 74 spaces. An estimated amount of 25% of the parking will be used at a given time. There will be no impact on public schools, other than improving the athletic ability of children in their baseball and softball programs during the off season. Fire trucks, police and ambulance will have access to the site. The impacts are within the standards expected for commercial zoned property in the area.

- 7. <u>Impact on Public Utilities.</u> None. There will be no changes to the building or site which utilizes on-site well and public sewer.
- 8. Storage and Handling of Hazardous Materials. None.
- 9. <u>Traffic Impact Study</u>. Grand River Avenue provides all access to the existing building and no access changes are proposed.

The change in use from retail sales to recreational baseball/softball training will be a reduction in traffic on the site from historical use and numbers. Traffic count data predicts that 2.22 trips are generated per batting cage. The proposed 3 cages will produce 13.32 trips during peak usage. The former use of the retail space as a garden center (English Gardens) generated 3.80 trips per 1,000 sq ft. The 6,000 sq ft retail store previously generated 22.80 trips during peak usage.

This reduction in parking needs and reduced trip generations will reduce the traffic impact on Grand River.

The existing sidewalk in front of the store, and reduction of traffic will increase pedestrian safety and access to the site.

- 10. Historic and Cultural Resources. None. There will be no changes to the building or site.
- 11. <u>Special Provisions</u>: there are no deed restrictions, protective covenants, master deed, or association bylaws.
- 12. <u>Sources</u>: Appraisal from Gerald Alcock Company, LLC, Ann Arbor, Michigan, dated March 14, 2013, Genoa Township Zoning Ordinance and Master Plan, Institute of Transportation Engineers Trip Generation Rate (PM Peak Hour), Trip Generation Manual 8<sup>th</sup> Edition.



October 20, 2014 Page 3

## **ATTACHMENTS**

Current Photographs of Site

Aerial from Google Maps

Gerald Alcock Company, LLC, Ann Arbor, Michigan, dated March 14, 2013 (excerpts)

Institute of Transportation Engineers Trip Generation Rate (PM Peak Hour), Trip Generation Manual 8th Edition
















Front view



Front view




Front view of retail / greenhouse building




Interior view of retail / greenhouse building



Interior view of retail / greenhouse building



Interior view of retail / greenhouse building



Photographs Taken by Alexander Groves on March 14, 2013




Side view of retail / greenhouse building



Rear view of retail / greenhouse building



Front view of office / retail building





Pole barn



Pole barn



Site view



Site view



West Grand River Road - looking west



West Grand River Road looking east

Photographs Taken by Alexander Groves on March 14, 2013



# **IDENTIFICATION OF PROPERTY**

**Real Property** 

Address

7341 West Grand River Avenue, Genoa Township, MI

Tax Identification Numbers

4711-13-100-006

Legal Description

SEC 13 T2N, R5E, BEG. 1169 FT. S AND 330 FT. E OF NW COR. OF E 1/2 OF NW 1/4 OF SEC. 13, THENCE E 363.5 FT., S 881 FT. TO CEN OF U.S. 16, TH N 70\*W 395 FT IN C.L. HWY, TH N 760.5 FT. TO BEG. 6.85A

#### **Furniture Fixtures And Equipment**

This appraisal excludes all personalty or trade fixtures found within the subject building.

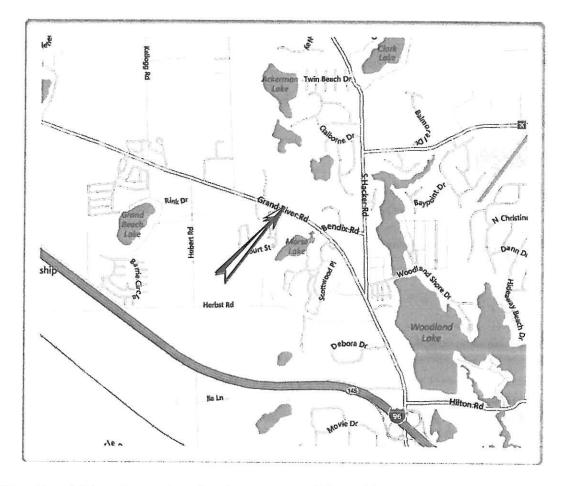
#### Client

The appraisers were engaged by Michigan Commerce Bank to prepare this appraisal report.

#### **Property Owner**

Title to the subject property is held by Francis & Wendy Leppek.






West Grand River Avnue is a five-lane commercial corridor that runs east to west in the immediate subject area but eventually turns to the south, just east of the subject property. Located across the street from the subject property and adjacent to the subject property on both sides are office developments. The Saint Joseph Mercy - Livingston County Hospital is located just further to the east of the subject.

The nearest expressway is Interstate I-96, located approximately one mile southeast of the property. This expressway runs predominantly east to west, connecting the subject area east to the western suburbs of Metropolitan Detroit and west to Howell and Lansing.






## Site and Yard Improvements

The overall site is mostly-rectangular-shaped and contains a total of 6.85+ acres or 298,386 square feet. The site has roughly 395 feet of frontage with an average depth of 821 feet. Access is provided by a curb cut off the north side of West Grand River Avenue. Topography is level and at grade. Gas, electricity, telephone service, water and sanitary sewer are



available to the subject site. However, the current improvements were never connected to the water and sewer lines. Hence, water is currently provided by a private well and sanitary disposal is provided by a septic system. The land to building ratio is 12.6 to one.



Improvements to the subject site include the subject structures, concrete walks and asphaltpaved parking. The site improvements are in average condition.



Overall, the site appears to be functionally adequate with adequate road frontage and road access.

#### **Building Improvements**

The subject property consists of a retail / greenhouse facility with 23,560 total square feet. Of that 33% of this area is retail and office space, 53% is greenhouse space, and 14% is pole barn space. Most improvements were built in 1998. The construction, finishes, and layout of the building are briefly summarized in the following discussions.

	12	42.00	
Unheated Pole Barn 3,200 SF.	ts Val 5040 FT 1670 green house	torist BOAD of SIT IN Connortmants	
1.5 Story Barn Converted to Office 1,860 SF			
β β	Tabi Kirkoft Jere	42 BT	teast 2420 FT green totales p
		R S	



#### Main Retail / Greenhouse Building

The main building contains a combination of retail and greenhouse space. It was constructed in 1998 and has 18,500 square feet. Of that, 6,000 square feet is retail space and 12,500 square feet is greenhouse space. The retail space is comprised of concrete block construction with a flat rubber membrane roof over steel decking. The ceiling height in this portion of the building is 16 feet. The retail space is heated and cooled by gas, forced-air heat with central air conditioning. There are three greenhouse areas that are attached to the retail area. They have metal framing with polycarbonate plastic walls, concrete flooring, and a hanging tube watering system with drip pipes. The greenhouse areas are heated by ceiling-mounted space heaters. This building is in average condition.

#### Barn Converted to Retail / Office

This barn was originally constructed in 1934 as an agricultural barn but moved to it's current location and renovated in subsequent years into a retail and office use. This building has 1,860 square feet over 1.5 stories and is in average to fair condition. Construction is wood frame with a wood exterior and asphalt shingle roof.

#### Pole Barn

The pole barn contains 3,200 square feet and is unheated. Construction is wood frame with a steel-sided exterior and an asphalt shingle roof. The pole barn was constructed in 1998.

In all, we give the facility a 16 year effective age and a 40 year total economic life. Hence, the remaining economic life is 24 years.

#### Easements

The appraisers have not been provided with current title work or current survey on the subject property. The appraisers express no opinion as to the existence of easements or other restrictions on the subject property that would adversely affect the subject's market value or in any way create an exception to clear title. For the purposes of this appraisal, it is presumed that any easements or restrictions to clear title consist only of typical utility easements that do not preclude normal development of the site and have no influence on the subject's market value.

### INSTITUTE OF TRANSPORTATION ENGINEERS TRIP GENERATION RATE (PM Peak Hour)

(Trip Generation Manual, 8th Edition)

Code Description	Unit of Measure	Trips Per Unit	Code	Description	Unit of Measure	Trips Per Unit
PORT AND TERMINAL			432	Golf Driving Range	Tees / Driving Positions	1.25
30 Truck Terminal	Acres	6.55	433	Batting Cages	Cages	2.22
90 Park and Ride Lot with Bus Service	Parking Spaces	0,62	435	Multi-Purpose Recreational Facility	Acres	5.77
INDUSTRIAL			437	Bowling Alley	1,000 SF	3.54
110 General Light Industrial	1,000 SF	0.97	441	Live Theater	Seats	0.02
120 General Heavy Industrial	Acres	2.16	443	Movie Theater without Matinee	1.000 SF	6.16
130 Industrial Park	1,000 SF	0.86	444	Movie Theater with Matinee	1,000 SF	3.80
140 Manufacturing	1,000 SF	0.73	445	Multiplex Movie Theater	1,000 SF	4.91
150 Warehousing	1,000 SF	0.32	452	Horse Race Track	Acres	4.30
151 Mini-Warehouse	1,000 SF	0.26	454	Dog Race Track	Attendance Capacity	0.15
152 High-Cube Warehouse	1,000 SF	0.10	460	Arena	Acres	3.33
170 Utilities	1,000 SF	0.76	473	Casino / Video Lottery Establishment	1,000 SF	13.43
RESIDENTIAL			480	Amusement Park	Acres	3.95
210 Single-Family Detached Housing	Dwelling Units	1.01	488	Soccer Complex	Fields	20.67
220 Apartment	Dwelling Units	0.62	490	Tennis Courts	Courts	3.88
230 Residential Condominium / Townhouse	Dwelling Units	0.52	491	Racquet / Tennis Club	Courts	3.35
240 Mobile Home Park	Dwelling Units	0.59	492	Health / Fitness Club	1,000 SF	3.53
251 Senior Adult Housing - Detached	Dwelling Units	0.27	493	Athletic Club	1,000 SF	5.96
252 Senior Adult Housing - Attached	Dwelling Units	0.16	495	Recreational Community Center	1,000 SF	1.45
253 Congregate Care Facility	Dwelling Units	0.17		TUTIONAL		
254 Assisted Living	Beds	0.22	520	Elementary School	1,000 SF	1.21
255 Continuing Care Retirement Community	Dwelling Units	0.29		Middle School / Junior High School	1,000 SF	1.19
LODGING			530	High School	1,000 SF	0.97
310 Hotel	Rooms	0.59	536	Private School (K-12)	Students	0.17
320 Motel	Rooms	0.47	540	Junior / Community College	1.000 SF	2.54
330 Resort Hotel	Rooms	0.42	560	Church	1.000 SF	0.55
RECREATIONAL			565	Daycare Center	1.000 SF	12.46
411 City Park	Acres	0.16 *	566	Cemetery	Acres	0.84
412 County Park	Acres	0.06	571	Prison	1,000 SF	2.91
413 State Park	Acres	0.07 *	590	Library	1,000 SF	7.30
415 Beach Park	Acres	1.30	591	Lodge / Fraternal Organization	Members	0.03
416 Campground / Recreation Vehicle Park	Camp Sites	0.37	MEDIC		CONTRACTOR OF THE PARTY OF THE	
417 Regional Park	Acres	0.20	610	Hospital	1,000 SF	1.14
420 Marina	Berths	0.19	620	Nursing Home	1,000 SF	0.74
430 Golf Course	Acres	0.30	630	Clinic	1.000 SF	5.18
431 Miniature Golf Course	Holes	0.33	640	Animal Hospital / Veterinary Clinic	1,000 SF	4.72

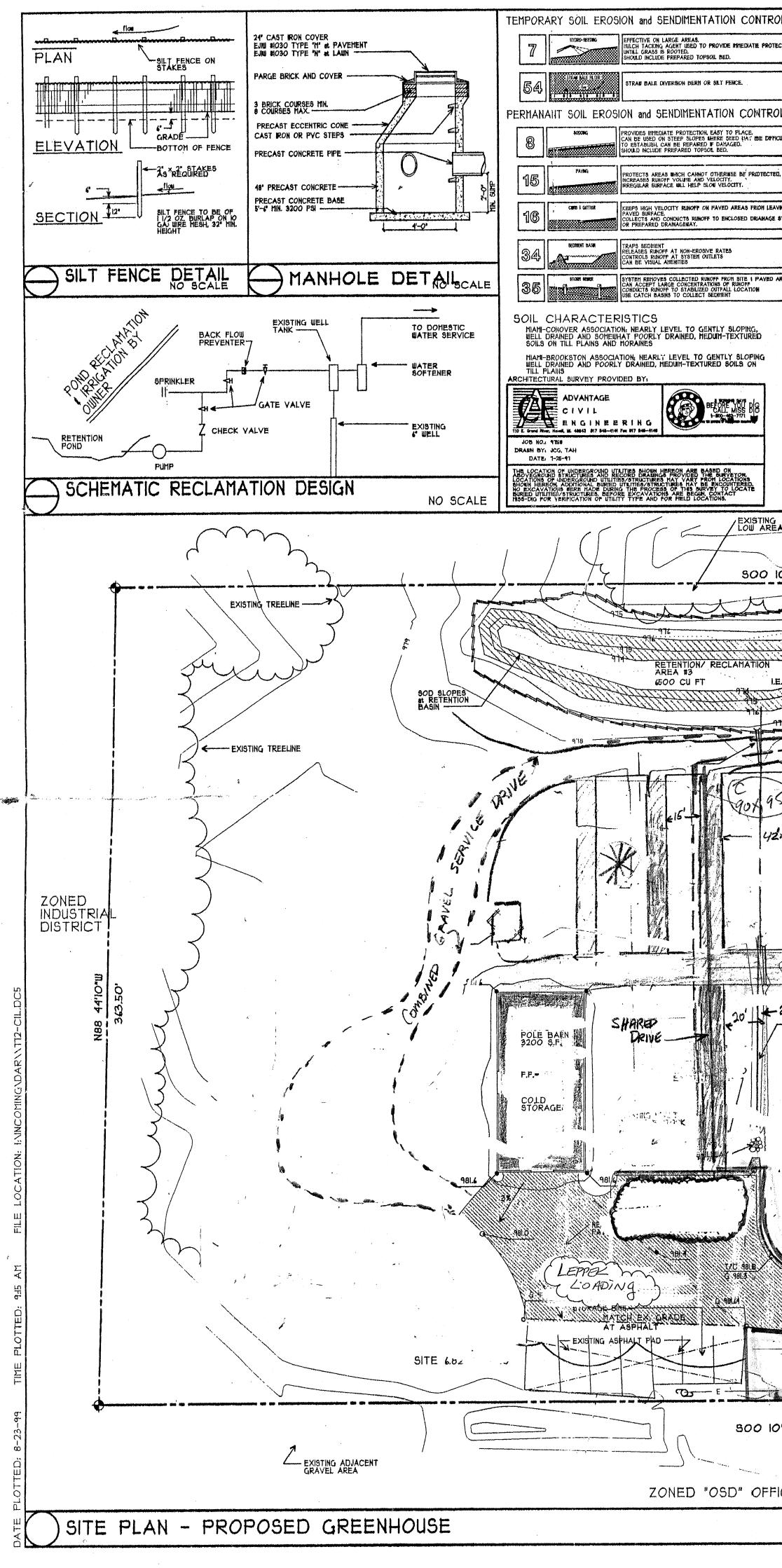
×0

Code Description		Unit of Measure	Trips Per Unit	Code	Description	Unit of Measure	Trips Per Unit
OFFICE	and a second		Onic		Apparel Store	1.000 SF	3.83
710 General Office Building	and the second se	1.000 SF	1.49		Arts and Craft Store	1,000 SF	6.21
714 Corporate Headquarters	Building	1,000 SF	1.40		Pharmacy / Drugstore without Drive-	1,000 3F	0.21
715 Single Tenant Office Buil		1,000 SF	1.73	880	Through Window	1,000 SF	8.42
720 Medical-Dental Office Bu		1.000 SF	3.46	-	Pharmacy / Drugstore with Drive-Through	1000 at 100 at 100	
730 Government Office Buildi		1,000 SF	1,21	881	Window	1,000 SF	10.35
732 United States Post Office		1,000 SF	11.12	890	Furniture Store	1,000 SF	0.45
733 Government Office Com	lex	1,000 SF	2.85		Video Rental Store	1,000 SF	13.60
750 Office Park		1,000 SF	1.48	SERV		1,000 01	13.00
760 Research and Developm	ent Center	1.000 SF	1.07	911	Walk-In Bank	1.000 SF	12.13
770 Business Park		1,000 SF	1.29	912	Drive-In Bank	1,000 SF	25.82
RETAIL	Second Street and Second		1.20		Drinking Place	1,000 SF	11.34
812 Building Materials and Lu	mber Store	1,000 SF	4,49	931	Quality Restaurant	1,000 SF	7.49
813 Free-Standing Discount S		1,000 SF	4.61		High-Turnover (Sit-Down) Restaurant	1,000 SF	11.15
814 Specialty Retail Center		1,000 SF	2.71		Fast Food Restaurant without Drive-		
815 Free Standing Discount S	Store	1,000 SF	5.00	933	Through Window	1,000 SF	26.15
816 Hardware / Paint Store		1,000 SF	4.84		Fast Food Restaurant with Drive-Through		
817 Nursery (Garden Center)		1,000 SF	3.80	934	Window	1,000 SF	33.84
818 Nursery (Wholesale)		1,000 SF	5.17		Fast Food Restaurant with Drive-Through		
820 Shopping Center		1,000 SF	3.73	935	Window and No Indoor Seating	1,000 SF	153.85
823 Factory Outlet Center		1,000 SF	2.29		Coffee / Donut Shop without Drive-Through	1.121.122	
841 New Car Sales		1,000 SF	2.59	936	Window	1,000 SF	40.75
843 Automobile Parts Sales		1,000 SF	5.98		Coffee / Donut Shop with Drive-Through		
848 Tire Store		1,000 SF	4.15	937	Window	1,000 SF	42.93
850 Supermarket		1,000 SF	10.50		Coffee / Donut Shop with Drive-Through		-7477-7
851 Convenience Market (Op	en 24 Hours)	1,000 SF	52.41	938	Window and No Indoor Seating	1,000 SF	75
852 Convenience Market (Op	en 15-16 Hours)	1,000 SF	34.57	0.40	Bread / Donut / Bagel Shop with Drive-		55 55
853 Convenience Market with	Gasoline Pumps	1,000 SF	59.69	940	Through Window	1,000 SF	19.56
854 Discount Supermarket		1,000 SF	8.90	941	Quick Lubrication Vehicle Shop	Service Bays	5,19
857 Discount Club		1,000 SF	4.24	942	Automobile Care Center	1,000 SF	3.38
860 Wholesale Market		1,000 SF	0.88	943	Automobile Parts and Service Center	1.000 SF	4.46
861 Sporting Goods Supersto	re	1,000 SF	3.10	944	Gasoline / Service Station	Fueling Positions	13.87
862 Home Improvement Supe	erstore	1,000 SF	2.37	0.45	Gasoline / Service Station with		
863 Electronics Superstore		1,000 SF	4.50	945	Convenience Market	Fueling Positions	13.38
864 Toy / Children's Supersto	re	1,000 SF	4.99	946	Gasoline / Service Station with	Evalian Devilia	40.04
866 Pet Supply Superstore		1,000 SF	3.38	940	Convenience Market and Car Wash	Fueling Positions	13.94
867 Office Supply Superstore		1,000 SF	3.40	947	Self Service Car Wash	Stalls	5.54
875 Department Store		1,000 SF	1.78	948	Automated Car Wash	1.000 SF	14.12

Note: All land uses in the 800 and 900 series are entitled to a "passby" trip reduction of 60% if less than 50,000 ft<sup>2</sup> or a

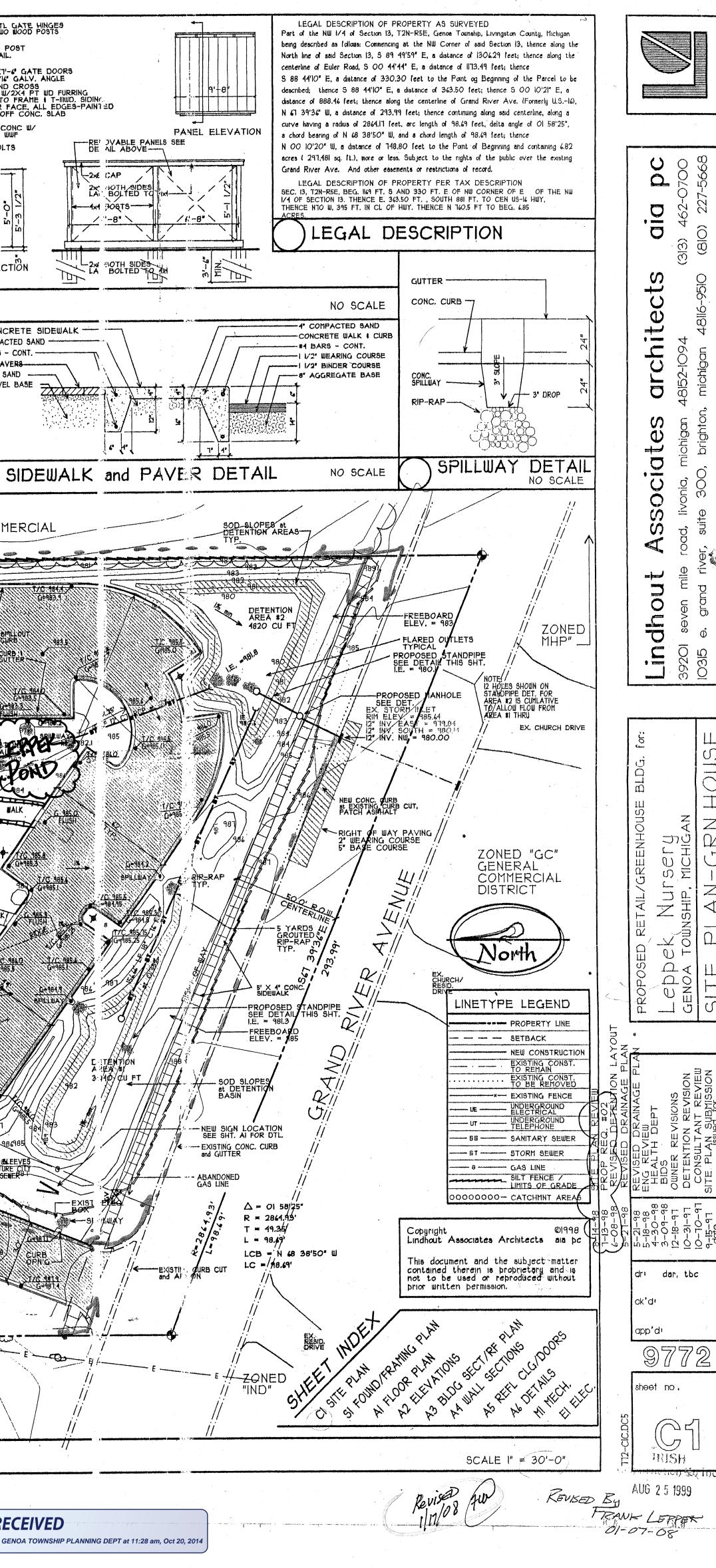
reduction of 40% if equal to or greater than 50,000 ft<sup>2</sup>.

\* Approximated by 10% of Weekday average rate.



.

OLS	DETENTION AREA #/ DESCRIPTION COEFFICIENT AREA SQ FT	BACKFILL WITH 3" WASHED STONE, THEN CHOKE WITH M.D.O.T. 4 STONE	
ection	ROOF         O.85         O.95         O           PAVEMENTS         0.9         13489           LAWNS         0.12         21533	12" CHP OUTLET PIPE	1xt4 WOOD PO SELE DETAIL. PR2. 5'-II'X1'-4
	HULCHOI2O TOTALS	BAR GRATE	W/(2X2X3/16" FR?AME AND BRACING W/2
DLS	OUTFLOW CALCULATION REQUIRED STORAGE VOLUME: 3020 OPENING AREA: 3.4 OPENING AREA: 3.4	DETENTION AREA # DETENTION AREA # DETENTION AREA #2 INVERT ELEV_ 1013' INVERT ELEV_ 100/	HOLD 3' OFF
KULT	STORAGE AREA DESIGN     OF ENING DIALITER     21       BASE AREA     625       DEPTH     1.9       RIM     2375     No.P. HOLES       1.1	FREE BOARD ELEV.; 195.0'         FREE BOARD ELEV.; 193.0'           ISH ILEV.; 194.0'         ISH ELEV.; 192.0'	
	TOTAL VOLUME 3040 5 - " HOLES DETENTION AREA #2	DETENTION BASM	BEFORE INSTALLATION 2. ALL HARDWARE TO BE HEAVY-DUTY GALVANIZED STEEL. 2x1 × 16" O.C.
	DESCRIPTION COEFFICIENT AREA SQ FT	12" CHP OUTLET PIPE	TRASH GATE HARDWARE ON 3/8" SHEATH>
VING System	PAVEMENTS         0.9         11531           LAWNS         0.12         3110           MULCH         0.12         0.12           TOTALS         18641	STANDPIPE at DETENTION AREA #1 OUTLET HOLES - 5 ea et 1º DIA. STANDPIPE at DETENTION AREA #2 OUTLET HOLES - 12 ea et 1º DIA.	I. DUMPSTER GATEL 3 PR. STANLEY BOLT HOOK AND STRAP HINGE-GALV. STEEL. 19' STRAP 3/4'X4' BOLT. 2 STANLEY CANE BOLT COROO 12'X1/2' BOLT U/BRACKETS-GALV. STEEL. 24 SASE
	TRIBUTARY AREA = LI2 ACRES OUTFLOW CALCULATION REQURED BTORAGE VOLUME: 3946 OPENING AREA: 4.8	4' DIA., 4' THICK CONC. HASE	BOLT U/BRACKETS-GALV. STEEL. 2x1 GUIDE
AREAD	STORAGE AREA DESIGN OPENING DIAMETER 25 BASE AREA 1150	PROFILE VIEW	PANEL SECT
	RIM 2110 Na $\frac{1}{10}$ Holes 40 TOTAL VOLUME 3952 14 + 60 = 11 HOLES	STAND PIPE DETAIL	DUMPSTER SCREEN
	RETENTION AREA #3		E CURB I GUTTER 4" CONCR
	DESCRIPTION COEFFICIENT AREA SQ FT ROOF 0.55 21280 PAVENENTS 0.5 14090	5 1/2" I 3/4" / I 1/2" WEA	IS - CONT
	LAUNS 0.2 4266 GRAYEL 0.35 0 TOTALS 18056 TRIBUTARY AREA = L19 ACRES	BASE	DER COURSE
	REQURED STORAGE VOLUME: 4965		
	STORAGE AREA DESIGN BASE AREA KOO DEPTH 2 RIN 4190		2'-0"
	TOTAL VOLUME 4390		SPILL OUT CURB
	DRAINAGE CALCULATIONS	CURB DETAIL NO SCALE	() SPILL OUT CURB
A	913		ZO IED "GC" GE IERAL COMME
	868.46' 915		DISTRICT
10'21"E			
	Ro	LY HOUSE	PRKING
	Lepek Nursery	Production	
E. 916	WERFLOW PAR	44/Mg	
	Or OVENI		
HT		GREET 2000	
5	1 + tol D 100	x15	F.D. 10' 984.6 17C 984.5 at 0.5% FLUSH & BALL 17C 984.5 C-988.8 C-988.
$\langle \rangle$	GREEN I		PAVERS
1	SHAL	BO' GREENHOUSE 60'	
	145 - 8" PVC	C.O. PVC	RBO.O' 984.9
		* PVC	984.5 9 9 9 9 9 9 9 9 9 9 9 9 9 9 9 9 9 9 9
	F.C	CREENHOUSE AN A	
		5040 3.F. 5000 4" PVC SAN	
friender.		A CONTRACTOR OF	
. 22'-			
1	NG DITCHLINE	(all)	
		- abs	70×40)
	240+135		
	3 ( 22, 400 M	PRELID 12XXII   EX. 1000 12XXII   GA. TANK RED BAR D	
		EXISTING BUILDING	
4		L'ANTE	1. 18 5 6 6 6 6 6 6 19 1
	SHADE	SHADE	Hillsipe Of 1986
		×	PARISING "F"
	E LINNIT, 1	I FI HE FISH TWEEK	
V NO	CONC 82 100 1 SIDE 7/C 482.3 100 TVC 482.8	LIF G. 483.0 BB	a net in the second sec
New <b>-</b>	Contra - E - E - E	=! 335' × (12') = 4020 M	
E	tuning in the second second	XISTING OVERHEAD POWERLINES O REMAIN	a function of the second
0'20"E	<b>148.80'</b>		HEDGE ROW
		10/20/14 Special Use Application	
ICE-S	BERVICE DISTRICT PARKING		
<u>с такон раз со со со с</u> :	***************************************	20 Leppek Back Yard Area	
10 - 10 - 10 - 10 - 10 - 10 - 10 - 10 -			, REC
			REC By GEN







CIVIL ENGINEERS LAND SURVEYORS 2183 PLESS DRIVE, BRIGHTON, MICHIGAN 48114-9463 (810) 227-9533 FAX (810) 227-9460 EMAIL: desine@desineinc.com

October 29, 2014

Genoa Township Planning Commission c/o Kelly VanMarter, AICP 2980 Dorr Road Brighton, Michigan 48116

#### Re: Red Olive Restaurant 3838 East Grand River Avenue Section 5, Genoa Township, Livingston County

Dear Planning Commission Members,

Please accept this letter as our request to table the referenced project at the November 10<sup>th</sup>, 2014 meeting. We are currently working on addressing concerns raised by your consultants and staff with the site plan and the inclusion of this site into the existing NR-PUD development.

Thank you for your consideration on this matter. If you have any questions, please contact me at your convenience.

Respectfully submitted;

DESINE INC.

Barl ane

James M. Barnwell, P.E.

132308/GENOA ltr.10292014



# GENOA CHARTER TOWNSHIP Application for Site Plan Review

GENDA TOWNSHIP

APR 3 0 2014

TO THE GENOA TOWNSHIP PLANNING COMMISSION AND TOWNSHIP BOARD:
APPLICANT NAME & ADDRESS: LLC 1051 AhmaRBoR Fe MI 48170 If applicant is not the owner, a letter of Authorization from Property Owner is needed.
OWNER'S NAME & ADDRESS: PKSS, LLC 29329 Paramount Court Farmington Hills, MI 48331
SITE ADDRESS: 3838 E. Grand River Ave, Howell PARCEL #(s): 11-05-400-025
APPLICANT PHONE: $(248)$ 755-1400 OWNER PHONE: ()
OWNEREMAIL: PeterGoulas & Gmail, COM
LOCATION AND BRIEF DESCRIPTION OF SITE: Southside of Grand River Ave
approximately 950 feet west of Latson Ave. The existing building
(formerly Prarie House Restaurant) will be de commissioned and
demolished. A new Red Olive restaurant is proposed.
BRIEF STATEMENT OF PROPOSED USE: <u>A new restaurant</u> , without alcohol
and without a drive-thru pickup, is proposed.
and without a diffe inthe pictup, is proposed
THE FOLLOWING BUILDINGS ARE PROPOSED: One building is proposed for
the new restaurant.
The new les an ard.
I HEREBY CERTIFY THAT ALL INFORMATION AND DATA ATTACHED TO AND MADE PART OF THIS APPLICATION IS TRUE AND ACCURATE TO THE BEST OF MY
KNOWLEDGE AND BELIEF.
BY: Coulors
20220 Paramenta Farminton Hills 4, 1823
ADDRESS: (775)291 [0 0110011 CF1 01111901 11115 F1] 050

Page 1 of 9

Contact Information - Review Letter	rs and Correspondence shall be forwa	rded to the following:	1
whete Goulas of	Red Olive	at Pete Goulas of	Gimail Com
Name	Business Affiliation	E-mail Address	

FEE EXCEEDANCE AGREEMENT					
As stated on the site plan review fee schedule, all site plans are allocated two (2) consultant reviews and one (1) Planning Commission meeting. If additional reviews or meetings are necessary, the applicant will be required to pay the actual incurred costs for the additional reviews. If applicable, additional review fee payment will be required concurrent with submittal to the Township Board. By signing below, applicant indicates agreement and full understanding of this policy.					
SIGNATURE:	P. Coulars	DATE: 04 28 2014			
DEINT NAME	te Goulas	PHONE 248 755-1408			
Address: 21329	ADDRESS: 29329 Paramount Ct. Farmington Hills MI 48331				

<b>S</b> <b>S</b> <b>S</b> <b>S</b> <b>S</b> <b>S</b> <b>S</b> <b>S</b> <b>S</b> <b>S</b>	GENOA CHARTER TO Application for Re-Zoi	050 2 0 2014	
APPLICANT NAME: OWNER NAME: PARCEL #(s):	KJJ.LLC AD	DDRESS: <u>Same</u> 29329 Haramount Ct DDRESS: Farmington Hulls New MARY PHONE: (248) 755-1408	48331

We, the undersigned, do hereby respectfully make application to and petition the Township Board to amend the Township Zoning Ordinance and change the zoning map of the township of Genoa as hereinafter requested, and in support of this application, the following facts are shown:

#### A. REQUIRED SUBMITTAL INFORMATION

- 1. A legal description and street address of the subject property, together with a map identifying the subject property in relation to surrounding properties;
- 2. The name, signature and address of the owner of the subject property, a statement of the applicant's interest in the subject property if not the owner in fee simple title, and proof of consent from the property owner:
- 3. It is desired and requested that the foregoing property be rezoned from:

Regional Commercial Districto Nou Residential Planned Unit Development

- 4. A site plan illustrating existing conditions on the site and adjacent properties; such as woodlands, wetlands, soil conditions, steep slope, drainage patterns, views, existing buildings, sight distance limitations, relationship to other developed sites, and access points in the vicinity;
- 5. A conceptual plan demonstrating that the site could be developed with representative uses permitted in the requested zoning district meeting requirements for setbacks, wetland buffers access spacing, any requested service drives and other site design factors;
- 6. A written environmental assessment, a map of existing site features as described in Article 18 describing site features and anticipated impacts created by the host of uses permitted in the requested zoning district;
- 7. A written description of how the requested rezoning meets Sec. 22.04 "Criteria for Amendment of the Official Zoning Map."
- 8. The property in question shall be staked prior to the Planning Commission Public Hearing.

#### B. DESCRIBE HOW YOUR REOUESTED RE-ZONING MEETS THE ZONING ORDINANCE CRITERIA FOR AMENDING THE OFFICIAL ZONING MAP:

1. How is the rezoning consistent with the goals, policies and future land use map of the Genoa Township Master Plan, including any subareas or corridor studies. If not consistent, describe how conditions have changed since the Master Plan was adopted?

achod

2. Are the site's physical, geological, hydrological and other environmental features suitable for the host of uses permitted in the proposed zoning district?

be attached 3. Do you have any evidence that a reasonable return on investment cannot be received by developing the property with one (1) of the uses permitted under the current zoning? Soc attached 4. How would all the potential uses allowed in the proposed zoning district be compatible with surrounding uses and zoning in terms of views, noise, air quality, the environment, density, traffic impacts, drainage and potential influence on property values? boo attached 5. Are infrastructure capacity (streets, sanitary sewer, water, and drainage) and services (police and fire protection, etc.) sufficient to accommodate the uses permitted in the requested district? De attached 6. Is there a demonstrated demand in Genoa Township or the surrounding area for the types of uses permitted in the requested zoning district? If yes, explain how this site is better suited for the zoning than others which may be planned or zoned to accommodate the demand. Dog attached

7. If you have a particular use in mind, is another zoning district more appropriate? Why should the Township re-zone the land rather than amend the list of uses allowed in another zoning district to accommodate your intended use?

be attached

8. Describe any deed restrictions which could potentially affect the use of the property.
See attached
C. AFFIDAVIT
The undersigned says that they are the <u>Outper</u> (owner, lessee, or other specified interest) involved in this petition and that the foregoing answers and statements herein contained and the information herewith submitted are in all respects true and correct to the best of his/her knowledge and belief.
BY: Pete (Panaguotis) Goulas.
ADDRESS: 29329 Paramount Caurt, Farmington Hulls MI 48331
(coular)
SIGNATURE
The following contact should also receive review letters and correspondence:
Name: James M. Barnwell Email: desine edesine inc. com
Business Affiliation: Engineer
FEE EXCEEDANCE AGREEMENT
As stated on the site plan review fee schedule, all site plans are allocated two (2) consultant reviews and one (1) Planning Commission meeting. If additional reviews or meetings are necessary, the applicant will be required to pay the actual incurred costs for the additional reviews. If applicable, additional review fee payment will be required concurrent with submittal to the Township Board. By signing below, applicant indicates agreement and full understanding of this policy.
PROJECT NAME: Red Olive
PROJECT LOCATON & DESCRIPTION: 3838 E. Grand River Howell ME 48843
SIGNATURE: POULOD DATE: 09 23 20 4
PRINT NAME: PETE (PANAGIOTIS) GOULOD PHONE OF 8755-1408

· . .

COMPANY NAME & ADDRESS: PHJJ In 29329 Auranourit Ct. Farmington Hills

1) The existing restaurant was constructed on the 1 acre parcel in the mid 1990s and the property is currently zoned Regional Commercial District. The requested rezoning to Non-Residential Planned Unit Development District (NR-PUD) is consistent with the adjoining property. The property to the north across Grand River is zoned Mixed Use Planned Unit Development District (MU-PUD). The inclusion of this parcel into the existing PUD is consistent with Genoa Township Master Plan and studies of the Latson Road / Grand River corridor. The proposed use as a restaurant is consistent with the past use.

mar to

- 2) The site gently slopes from north to south and is served by municipal sewer and water. Storm water currently discharges into the storm sewers serving the surrounding parcels. The site has supported a similar use in the past.
- The property can support the current and proposed use. The rezoning will permit the inclusion of the parcel into the existing PUD. This will permit a more cohesive integrated redevelopment of the property.
- 4) The potential uses of the property are commercial uses which are consistent with the restaurants, general merchandise stores in the immediate area.
- 5) Infrastructure is currently serving the site and will be adequate for the proposed redevelopment. No additional demands on services are expected as a result of redeveloping the property.
- 6) There is a demand for commercial properties in the Grand River Corridor. This parcel is idealiy iocated to be rezoned to and attached to the existing PUD zoning. The site is currently surrounded by similarly zoned property.
- 7) The proposed use of the property is for a restaurant. The use is allowed in the current zoning, however, the rezoning will allow for an overall improvement to the access and utilization of the property. Eliminating left turns from Grand River to the site will improve traffic flow on Grand River
- 8) The property will enter into an Agreement with the existing PUD which will permit a sharing of existing improvements within the existing PUD and a sharing of associated costs.

### GENOA TOWNSHIP



GENOA CHARTER TOWNSHIP APPLICATION

Planned Unit Development (PUD)

APPLICANT NAME: PKJJ, LLC
APPLICANTEMAIL: Peteroulas DG mail. 60m
APPLICANT EMAIL: <u>Peteroulas &amp; Gmail</u> 600 APPLICANT ADDRESS & PHONE: 29329 Paramount Ct. ()
OWNER'S NAME:
OWNER ADDRESS & PHONE: 29329 Paramount , 248 755-1408
TAX CODE(S): 4711-05-400.025

**QUALIFYING CONDITIONS (To be filled out by applicant)** 

- 1. A PUD zoning classification may be initiated only by a petition.
- 2. It is desired and requested that the foregoing property be rezoned to the following type of PUD designation:
  - **Residential Planned Unit Development (RPUD)**
  - Planned Industrial District (PID)
  - Mixed Use Planned Unit Development (MUPUD)
  - Redevelopment Planned Unit Development (RDPUD)
  - Non-residential Planned Unit Development (NRPUD)
  - Town Center Planned Unit Development (TCPUD)
- 3. The planned unit development site shall be under the control of one owner or group of owners and shall be capable of being planned and developed as one integral unit.

EXPLAIN	Proposed a	Sacre NB-PUD
wight	existing	OT CLIE NO-FUD

- 4. The site shall have a minimum area of twenty (20) acres of contiguous land, provided such minimum may be reduced by the Township Board as follows:
  - A. The minimum area requirement may be reduced to five (5) acres for sites served by both public water and public sewer.
  - B. The minimum lot area may be waived for sites zoned for commercial use (NSD, GCD or RCD) where the site is occupied by a nonconforming commercial, office or industrial building, all buildings on such site are proposed to be removed and a new use permitted within the underlying zoning district is to be established. The Township Board shall only permit the PUD on the smaller site where it finds that the flexibility in dimensional standards is necessary to allow for innovative design in redeveloping the site and an existing blighted situation will be eliminated. A parallel plan shall be provided showing how the site could be redeveloped without the use of the PUD to allow the Planning Commission to evaluate whether the modifications to dimensional standards are the

Page 1 of 7

minimum necessary to allow redevelopment of the site, while still meeting the spirit and intent of the ordinance.

- C. The PUD site plan shall provide one or more of the following benefits not possible under the standards of another zoning district, as determined by the Planning Commission:
  - preservation of significant natural or historic features
  - a complementary mixture of uses or a variety of housing types
  - common open space for passive or active recreational use
  - mitigation to offset impacts
  - redevelopment of a nonconforming site where creative design can address unique site constraints.
- D. The site shall be served by public sewer and water. The Township may approve a residential PUD that is not served by public sewer or water, provided all lots shall be at least one (1) acre in area and the requirements of the County Health Department shall be met.

100e Size of property is acres.

90

DESCRIBE BELOW HOW THE REQUESTED PUD DESIGNATION COMPLIES WITH AFOREMENTIONED MINIMUM LOT SIZE REQUIREMENTS.

# STANDARDS FOR REZONING TO PLANNED UNIT DEVELOPMENT (RESPOND HERE OR WITHIN THE IMPACT STATEMENT)

 How would the PUD be consistent with the goals, policies and future land use map of the Genoa Township Master Plan, including any subarea or corridor studies. If conditions have changed since the Master Plan was adopted, the consistency with recent development trends in the area;

ched 00 n

se attack

 The compatibility of all the potential uses in the PUD with surrounding uses and zoning in terms of land suitability, impacts on the environment, density, nature of use, traffic impacts, aesthetics, infrastructure and potential influence on property values;

0+1 nuc bor

bo attached

 The capacity of infrastructure and services sufficient to accommodate the uses permitted in the requested district without compromising the "health, safety and welfare" of the Township;

Page 2 of 7

4. The apparent demand for the types of uses permitted in the PUD;

on attached AFFIDAVIT Ouner (owner, lessee, or other specified interest) The undersigned says that they are the involved in this petition and that the foregoing answers and statements herein contained and the information herewith submitted are in all respects true and correct to the best of his/her knowledge and belief. BY: Harmington Hills Mr. 48331 ADDRESS: 293 Contact Information - Review Letters and Correspondence shall be forwarded to the following: Engineer at desine Q desine inc. hmes arnul **Business** Affiliation E-mail Name CDM

FEE EXCEEDANCE AGREEMENT			
As stated on the site plan review fee schedule, all site plans are allocated two (2) consultant reviews and one (1) Planning Commission meeting. If additional reviews or meetings are necessary, the applicant will be required to pay the actual incurred costs for the additional reviews. If applicable, additional review fee payment will be required concurrent with submittal to the Township Board. By signing below, applicant indicates agreement and full understanding of this policy.			
PROJECT NAME: Red Olive			
PROJECT LOCATON & DESCRIPTION: 3838 E. Grand Ruler Howell N. 48843			
SIGNATURE: P. COLLON DATE: 09 23 7014 PRINT NAME: PONDQLOTIS GOUPHONE: 248 755-1408			
COMPANY NAME & ADDRESS: PKSS LLC.			

#### **PUD Application**

A Planned Unit Development Agreement was developed with Genoa Township for the surrounding parcels in 1999. The Planned Unit Development Agreement was between Randall L. Gunlock and Gienn C. Gunlock and Township of Genoa and was dated April 6, 1999. This property consisted of approximately 89 acres and is designated as a Non-residential Planned Unit Development (NR-PUD) At that time, the applicants parcel was under different ownership and was not included in the PUD Agreement between the Developer(s) and Genoa Township. Discussion was held at that time about inclusion of this parcel in the overall plan and was referenced as the Prairie House parcel.

The property has recently been acquired by the applicant with the intent of redeveloping the property with a restaurant. The applicants property is currently zoned Regional Commercial District (RCD). The applicant is requesting a rezoning to NR-PUD. Concurrently with this application the applicant is requesting an amendment to the existing PUD Agreement. It is the applicants intent to enter into an Agreement with the adjacent owners which will permit this property to share the existing improvements within the current development. This will improve the traffic circulation and create a more cohesive overall development. The applicants are seeking to amend the PUD Agreement with Genoa Township to allow the redevelopment to occur. The applicants parcel, which is approximately one acre in size would bring the total NR-PUD parcel to over 90 acres.

- 1) The NR-PUD designation is consistent with the surrounding existing growth patterns in the area. The surrounding parcels are currently zoned as a Planned Unit Development. The Latson Road / Grand River Avenue area has seen tremendous commercial growth since the Prairie House Restaurant was constructed. The NR-PUD and surrounding development were constructed subsequent to this development. With the applicant redeveloping the parcel, the integration of this parcel into the larger complex is consistent with the goals and policies of Genoa Township including encouraging cross connections of commercial properties.
- 2) The redevelopment of the property will be to the same use as previously on the property. Negligible negative impacts will occur as a result of the proposed development. A minor Increase in Impervious area is proposed. The access to Grand River is proposed to be limited to right turn in and out. Access will be provided to the internal NR-PUD drives.
- 3) The redevelopment is consistent with the zoning and master plan for Genoa Township. The use of the property will not compromise the existing infrastructure or services of the Township.
- 4) The additional parcel to the NR-PUD will not impact the character or proposed uses within the existing PUD and/or surrounding area.

# **RECEIVED**

By GENOA TOWNSHIP PLANNING DEPT at 4:39 pm, Sep 29, 2014

#### IMPACT ASSESSMENT for RED OLIVE RESTAURANT

#### **Owner:**

PKJJ, LLC 29329 Paramount Court Farmington Hills, MI 48331

Prepared by: DESINE INC. 2183 Pless Drive Brighton, Michigan 48114



September 25, 2014

#### A. INTRODUCTION

This impact assessment has been prepared pursuant to Article  $18 - \underline{SITE PLAN}$ <u>REVIEW</u> of the Zoning Ordinance for the Township of Genoa, Livingston County. This assessment addresses the impact of the proposed redevelopment of 1.11 acres on the natural features, economic condition, and social environment of the Township. The subject parcel is currently zoned RC (Regional Commercial) within the Official Township Zoning Map. Concurrently with this submittal the applicant is submitting a rezoning request to Non-Residential Planned Unit Development (NR-PUD). This zoning is consistent with the adjoining property. The applicant will be requesting the amendment to the existing PUD agreement to permit inclusion of this parcel.

The existing facilities include a 2,546 sq., ft. one-story building and a small parking area to the south of the building. Access to the existing parcel is via an easement from Grand River Avenue. The paved access drive crosses adjacent property to the east

The submitted Plan presents the applicant's intended demolition and decommissioning of the existing building and construction of a proposed restaurant 3,848 sq., ft. in area. Landscaping will be added to the site. Drainage will be collected by subsurface storm sewers and directed to a surface inlet to subsurface drainage at the southeast corner of the site. Additional access to the site will be through the existing private drive to the south. Traffic entering and exiting onto Grand River Avenue will be restricted to right turns only by means of a sign and a raised curb-island.

This impact assessment has been prepared under the direction of and by:

James M. Barnwell, P.E. DESINE INC. 2183 Pless Drive Brighton, Michigan 48114 (810) 227-9533

The civil engineering / surveying firm of DESINE INC. has been in practice since 1989. Mr. Barnwell is a licensed Civil Engineer with experience in private and municipal developments including a number of projects within Genoa Township and Livingston County.

#### **B.** SITE LOCATION / DESCRIPTION

The site consists of approximately 1.11 acres, which is currently zoned RC (Regional Commercial). The property is located along the south side of Grand River Avenue, approximately 950-feet westerly from Latson Road. The subject parcel currently has a 2,546 sq. ft. building with associated parking as presented on the Site Plan. The existing building and pavement will be demolished. A new 3,848 sq. ft. restaurant with curbed pavement will be constructed as shown on the Site Plan.

#### C. IMPACT ON NATURAL FEATURES

The existing topography of the site is generally flat, with a moderate grade from north to south. The site exhibits elevation differences from  $1,010 \pm 4$  at the north property line to  $1,003 \pm 4$  at the southeast property corner. Surface drainage is generally north to south. The current property has turf primarily north and east of the building and turf buffers adjacent to the parking pavement. The proposed layout slightly reduces the turf area and increases the landscaping vegetation.

The soils on the property are of the Miami Loam Series. The site is predominantly mild slopes of 2 to 6 percent. These soils are generally well drained, moderately permeable, loamy sands. The United States Department of Agriculture, Soil Conservation Service, prepared the soil classification as are presented in the "Soil Survey of Livingston County."

The applicant will be connecting to the existing sanitary sewer and water service leads to public sanitary sewer and water mains along Grand River Avenue. The sanitary lead will include a pre-treatment tank to collect fats, oils and greases prior to reaching the main. Routine maintenance to clean out the grease trap will be required.

The applicant is proposing to continue using the building and site features for food service related to their business (Red Olive Restaurant). The improvements to the site include new building construction, new parking lot, lighting, utilities and additional landscaping throughout the site.

A minor increase to the subject parcels impervious area is proposed. The impervious and pervious surfaces drain from north to south into a surface inlet at the southeast corner of the property. The applicant is proposing an infiltration gallery to minimize any impact on the exiting storm system. Runoff continues through subsurface drainage sewers to a community detention basin to the west. Storage from this detention basin drains westerly through private drains that eventually arrive at the Marion-Genoa County Drain.

No impact to local aquifer characteristics or groundwater recharge capacity is anticipated. Surface water runoff from the site currently percolates through the soils or flows into the community detention basin to the south.

A minimum variety of wildlife habitats exist on the property. Wildlife supported in these areas is generally smaller field animals and birds. The current uses of the adjacent properties and the existence of Latson Road and Grand River Avenue limits the quality of upland habitat available.

Existing vegetation on the site will be improved. The natural vegetation buffer along the property edges will remain. The overall quality and quantity of vegetation and ground cover will be improved.

#### D. IMPACT ON STORM WATER MANAGEMENT

Minor changes to the subject parcels impervious areas are proposed that will not result in any significant change in the site run-off. A small portion of the site within the Grand River Avenue Right-of-Way will continue to be channeled to the Grand River Avenue drainage system. The south portion of the site will be collected by subsurface pipes outleting to the community detention basin to the west. An infiltration system is proposed to permit percolation of storm water. The existing vegetation filters the stormwater runoff prior to being detained in the existing pond.

Soil erosion and sedimentation are controlled by the provisions of the Natural Resources and Environmental Protection Act, No. 451 of the Public Acts of 1994, as amended and is administered by the Livingston County Drain Commissioner. The Contractor will be required to comply with all regulations including control during and after construction. Required silt fence and inlet filter locations are depicted on Sheet SE.

The Contractor shall be responsible for initiating and maintaining adequate dust control measures during and after construction. Dust control measures used during construction may consist of site watering, mulching of completed areas, installation of windbreak fencing, and application of chemical dust control materials.

Implementing soil erosion control methods will minimize any impact to adjoining properties due to the temporary ground disturbance proposed for the site. Impacts to adjacent properties due to surface water runoff will be minimized by the Soil Erosion and Sedimentation Control measures proposed.

#### E. IMPACT ON SURROUNDING LAND USES

The property to the north of the subject parcel, across Grand River Avenue, is zoned MUPUD (Mixed Use Planned Unit Development). The properties to the east, south and west of the subject parcel are zoned NRPUD (Non-residential Planned Unit Development). To the east is the Fifth Third Bank. To the south is Walmart. To the west is White Castle restaurant.

The subject property is currently zoned RC (Regional Commercial) District. The applicant is requesting a change to NRPUD (Non-residential Planned Unit Development) consistent with the adjoining parcels. No change in use is proposed. The improvements to the site are consistent with the commercial uses in the area. The additional landscaping will upgrade the functionality of the property. All areas disturbed by construction will require restoration as outlined in the project plans and required by the permitting agencies.

#### F. IMPACT ON PUBLIC FACILITIES AND SERVICES

The Livingston County Sheriff and Michigan State Police will provide Police protection. Additional services required to accommodate this development are anticipated to be minor.

The Brighton Area Fire Department as a part of an existing governmental agreement will provide fire protection service. An existing fire hydrant is located directly south of the subject property on the south side of the adjacent service drive. No additional fire protection is required to service this facility. The existing entrances for the property will provide access for fire trucks and emergency vehicles.

The upgrade of this facility will not create any direct adverse impact on the schools.

#### G. IMPACT ON PUBLIC UTILITIES

The property is presently served by municipal sewer and water systems.

Connection to the water main and sanitary sewer is possible through the existing leads located north of the existing building.

The site is serviced by electric, gas, phone and cable systems located along Grand River Avenue. These utilities currently service the site and the utility companies have indicated they have the ability to provide the necessary utilities to operate the proposed facility.

Storm water will continue to discharge to the southeast corner of the site where it enters the existing storm system. An infiltration system is proposed to minimize any impact on this system.

#### H. STORAGE AND HANDLING OF ANY HAZARDOUS MATERIALS

The restaurant uses within the proposed building will not use, store, generate and/or discharge potentially polluting materials with the possible exception of industrial strength degreasing solvents and cleaners. All solid wastes will be properly disposed of by a licensed disposal firm on a regular basis. A visually screened dumpster is proposed on the site to the south of the building.

Hazardous materials that may be stored on site may include cleaning supplies. These materials would be in extremely small quantities. The cleaning supplies shall not be stored in any rooms or closets that have a floor drain.

#### I. IMPACT ON TRAFFIC AND PEDESTRIANS

Current access to the site consists of one drive from Grand River Avenue. The proposed site plan shows access to the parcel being provided both from the existing drive off Grand River Avenue and from a new proposed drive to the south service drive. Patrons exiting

and entering the parcel to/from Grand River Avenue will be restricted to a right turn only. The south service drive will permit routing to the existing traffic lights on Grand River Avenue. The drives and parking will be paved and curbed.

The proposed use is generally consistent with the "Quality Restaurant" category (Code 831) found within the Trip Generation Manual. The building area consists of 3848 +/- total square feet. The average weekday experiences 9.40 trips per peak hour for each 1,000 square feet of gross floor area. A restaurant has a peak hour on Saturdays with 10.82 trips per peak hour for each 1,000 square feet of gross floor area. The anticipated trip generation during the weekday for the peak hour on the subject parcel is 36 trips. The peak hour on Saturday is projected at 41.6 trips.

A temporary one-lane closure may be required on Grand River during construction to direct traffic away from drive entrance work both at Grand River Avenue and the service drive to the south. The service drive to the south currently utilizes a timber retaining wall along the south property that will be removed and replaced with an at grade drive entrance.

The amount of parking being provided meets the Township Ordinance for restaurants with no drive through window and no alcohol served.

Loading will occur through the parking lot area in the back with no disruption to public traffic movement.

There is an existing sidewalk in front along Grand River Avenue with barrier free ramps at the driveway. The proposed curb island in the driveway will also include barrier free ramps.

No adverse impacts on vehicular or pedestrian traffic are anticipated.

#### J. SPECIAL PROVISIONS

No special provisions or requirements are currently proposed for this facility.

#### K. SITE LIGHTING

In addition to proposed building mounted exterior lights, three pole mounted lights, a maximum of 30 feet above parking lot grade, are proposed.

#### L. HOURS OF OPERATION

Hours of operation will be consistent with their existing locations as follows: 7:00 a.m. to 9:00 p.m. Monday – Thursday 7:00 a.m. to 10:00 p.m. Friday & Saturday 8:00 a.m. to 9:00 p.m. Sunday

# LEGAL DESCRIPTION

Reference: Commitment for Title Insurance by Metropolitan Title Company, Commitment No. 121556 2014, Commitment Date April 10, 2007 at 8:00 a.m., Rev. B July 10, 2007

The land referred to in this Commitment, situated in the County of Livingston, township of Genoa, State of Michigan, is described as follows:

PARCEL No. 2

A part of the Southeast 1/4 of Section 5 Town 2 North, Range 5 East, Genoa Township, Livingston County, Michigan, more particularly described as: Commencing at the Southeast Corner of Section 5 Town 2 North, Range 5 East, Genoa Township, Livingston County, Michigan; thence N02°11'26"E 548.49 feet along the East line of said Section and the centerline of Latson Road; thence N60°51'00"W 982.34 feet along the centerline of Grand River Avenue to the POINT OF BEGINNING; thence S01°29'10"W 456.45 feet; thence N60°51'00"W 120.00 feet; thence N01°29'10"E 456.45 feet; thence S60°51'00"E 120.00 feet along said centerline of Grand River Avenue to the Point of Beginning. Subject to and together with easements and restrictions affecting title to the above described premises.

#### EASEMENT PARCEL


A non-exclusive easement for ingress and egress over a fifty foot wide strip of land being more particularly described as follows: Commencing at the Southeast Corner of Section 5, Town 2 North, Range 5 East, Genoa Township, Livingston County, Michigan; thence N02°11'26"E 548.49 feet along the East line of said Section and the centerline of Latson Road; thence N60°51'00"W 925.89 feet along the centerline of Grand River Avenue to the POINT OF BEGINNING; thence S01°29'10"W 173.79 feet; thence N88°30'50"W 50.00 feet; thence N01°29'10"E 200.00 feet; thence S60°51'00"E 56.45 feet along said centerline of Grand River Avenue to the Point of Beginning. Being a part of the Southeast 1/4 of Section 5, Town 2 North, Range 5 East, Genoa Township, Livingston County, Michigan.

Tax Item No. 4711-05-400-025 201 47070

PROPERTY AREAS PARCEL 2 CONTAINING ±48513 SF; ±1.11 ACRES EASEMENT PARCEL CONTAINING ±9344 SF; ±0.21 ACRES

# PROPOSED SITE PLAN FOR RED OLIVE RESTAURANT 3838 E. GRAND RIVER AVE, HOWELL

# PART OF THE SOUTHEAST 1/4 OF SECTION 5 T2N-R5E, GENOA TOWNSHIP, LIVINGSTON COUNTY, MICHIGAN



AERIAL PHOTOGRAPHY BY: Google maps

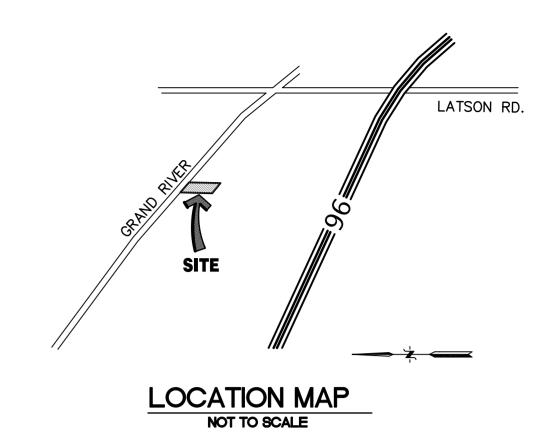
OWNER/DEVELOPER PKJJ, LLC

29329 PARAMOUNT COURT FARMINGTON HILLS, MI 48331 ARCHITECT

PUCCI + VOLLMAR 508 E. GRAND RIVER AVENUE BRIGHTON, MI. 48116 (810) 225-2930


# CIVIL ENGINEER/LAND SURVEYOR

DESINE INC. 2183 PLESS DRIVE BRIGHTON, MI. 48114 (810) 227-9533



# SHEET INDEX

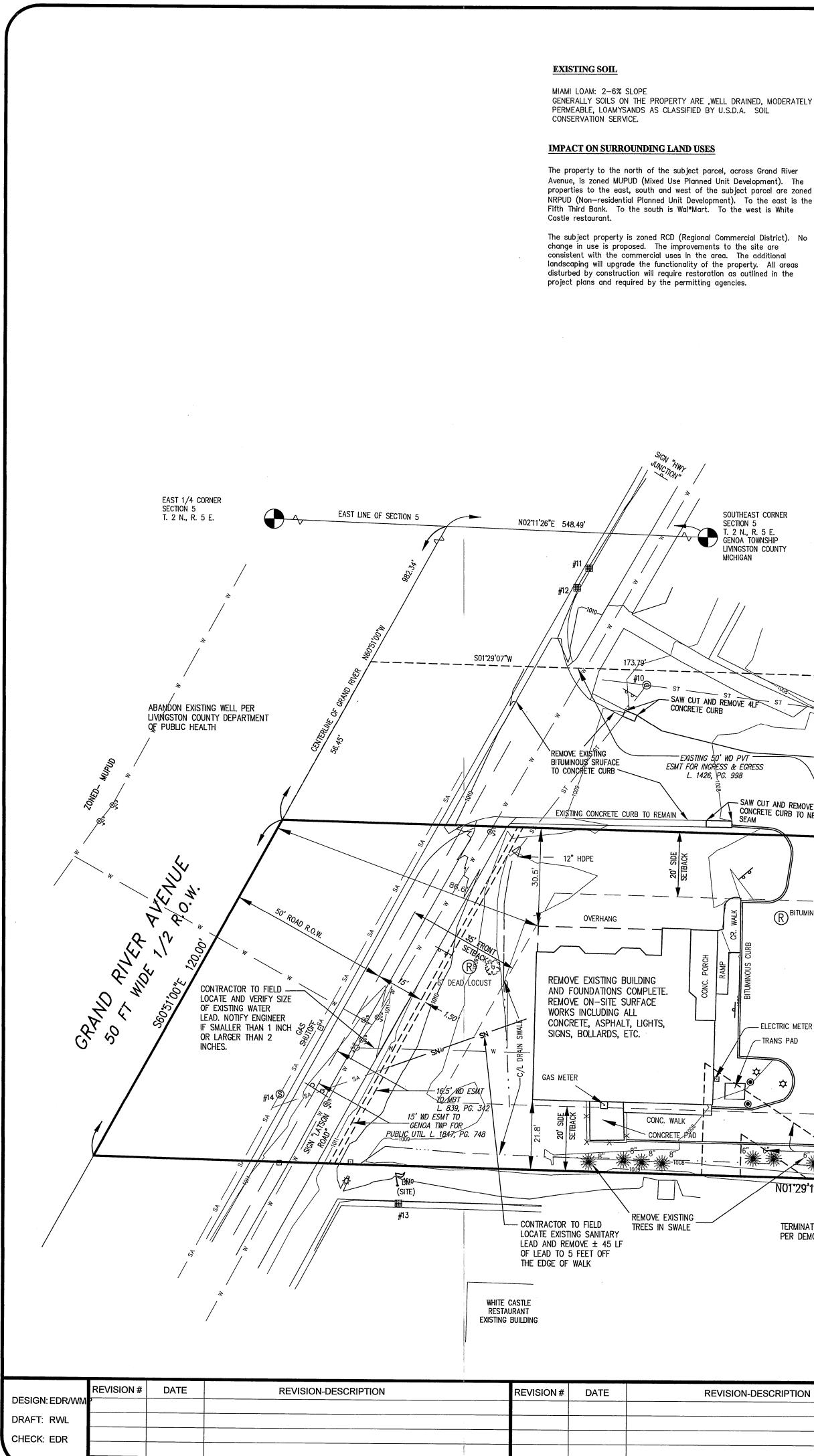
- EXISTING CONDITIONS AND DEMOLITION PLAN EX
- SITE DEVELOPMENT PLAN SP
- GRADING AND UTILITY PLAN GR
- SOIL EROSION AND SEDIMENT CONTROL PLAN SE1
- SOIL EROSION NOTES AND DETAILS SE2
- LANDSCAPE PLAN LA1
- LANDSCAPE NOTES AND DETAILS LA2
- LT1 PHOTO METRIC PLAN
- LT2 LIGHTING DETAILS
- SITE DEVELOPMENT NOTES AND DETAILS DT1
- STORM SEWER + SANITARY SEWER NOTES AND DETAILS DT2
- UNDERGROND DETENTION NOTES AND DETAILS DT3
- FLOOR PLANS A 1
- NORTH AND SOUTH ELEVATIONS A2
- EAST AND WEST ELEVATIONS A3



RECEIVED By GENOA TOWNSHIP PLANNING DEPT at 4:39 pm, Sep 29, 2014



REVISED	SCALE: NONE
SEP 18, 2014	PROJECT No.: 132308
	DWG NAME: 2308-COV
	PRINT: SEP 18, 2014
	AT OTHER



#### LEGAL DESCRIPTION

Reference: Commitment for Title Insurance by Metropolitan Title Company, Commitment No. 121556 2014, Commitment Date April 10, 2007 at 8:00 a.m., Rev. B July 10, 2007

The land referred to in this Commitment, situated in the County of Livingston, township of Genoa, State of Michigan, is described as

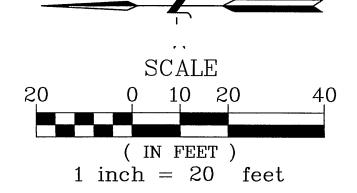
PARCEL No. 2

A part of the Southeast 1/4 of Section 5 Town 2 North, Range 5 East, Genoa Township, Livingston County, Michigan, more particularly described as: Commencing at the Southeast Corner of Section 5 Town 2 North, Range 5 East, Genoa Township, Livingston County, Michigan; thence N0271'26"E 548.49 feet along the East line of said Section and the centerline of Latson Road; thence N60'51'00"W 982.34 feet along the centerline of Grand River Avenue to the POINT OF BEGINNING; thence S01°29'10"W 456.45 feet; thence N60'51'00"W 120.00 feet; thence N01\*29'10"E 456.45 feet; thence S60'51'00"E 120.00 feet along said centerline of Grand River Avenue to the Point of Beginning. Subject to and together with easements and restrictions affecting title to the above described premises.

#### EASEMENT PARCEL

A non-exclusive easement for ingress and egress over a fifty foot wide strip of land being more particularly described as follows: Commencing at the Southeast Corner of Section 5, Town 2 North, Range 5 East, Genoa Township, Livingston County, Michigan; thence N0271'26"E 548.49 feet along the East line of said Section and the centerline of Latson Road; thence N60'51'00"W 925.89 feet along the centerline of Grand River Avenue to the POINT OF BEGINNING; thence S01°29'10"W 173.79 feet; thence N88'30'50"W 50.00 feet; thence N01'29'10"E 200.00 feet; thence S60'51'00"E 56.45 feet along said centerline of Grand River Avenue to the Point of Beginning. Being a part of the Southeast 1/4 of Section 5, Town 2 North, Range 5 East, Genoa Township, Livingston County, Michigan.

Tax Item No. 4711-05-400-025 201 47070



#### **EXISTING STRUCTURE INVENTORY**

CATCH BASIN #1 RIM/CENTER 1008.94 SOUTH 12" HDPE 1002.29 NORTHEAST 12" SDR 1003.59 NORTH 12" SDR 1002.64 NORTHWEST 12" HDPE 1002.34

CATCH BASIN #2 RIM/CENTER 1009.51 NORTH 12" HDPE 1002.01 NORTHWEST 12" HDPE 1001.91 WESTERLY 1001.11 EASTERLY 1001.11

SANITARY MANHOLE #3 RIM/CENTER 0.00 RIM & INVERTS NOT AVAILABLE

CATCH BASIN #4 RIM/CENTER 1008.08 SOUTHEAST 12' HDPE 1002.88

SANITARY MANHOLE #5 RIM/CENTER 0.00 RIM & INVERTS NOT AVAILABLE

CATCH BASIN #6 (ROUND) RIM/CENTER 1006.38

SOUTHEAST 12" HDPE 1006.38

CATCH BASIN #8 RIM/CENTER 1007.47 INVERTS NOT AVAILABLE

RIM/CENTER 1006.39

SOUTH 10" 1004.64

STORM SEWER MANHOLE #7

CATCH BASIN #9 RIM/CENTER 0.00 INVERTS NOT AVAILABLE

STORM SEWER MANHOLE #10 RIM/CENTER 1008.52 SOUTH 12" SDR 1003.72 NORTH 12" SDR 1003.62

RIM/CENTER 1009.58 INVERTS NOT AVAILABLE CATCH BASIN #12

CATCH BASIN #11

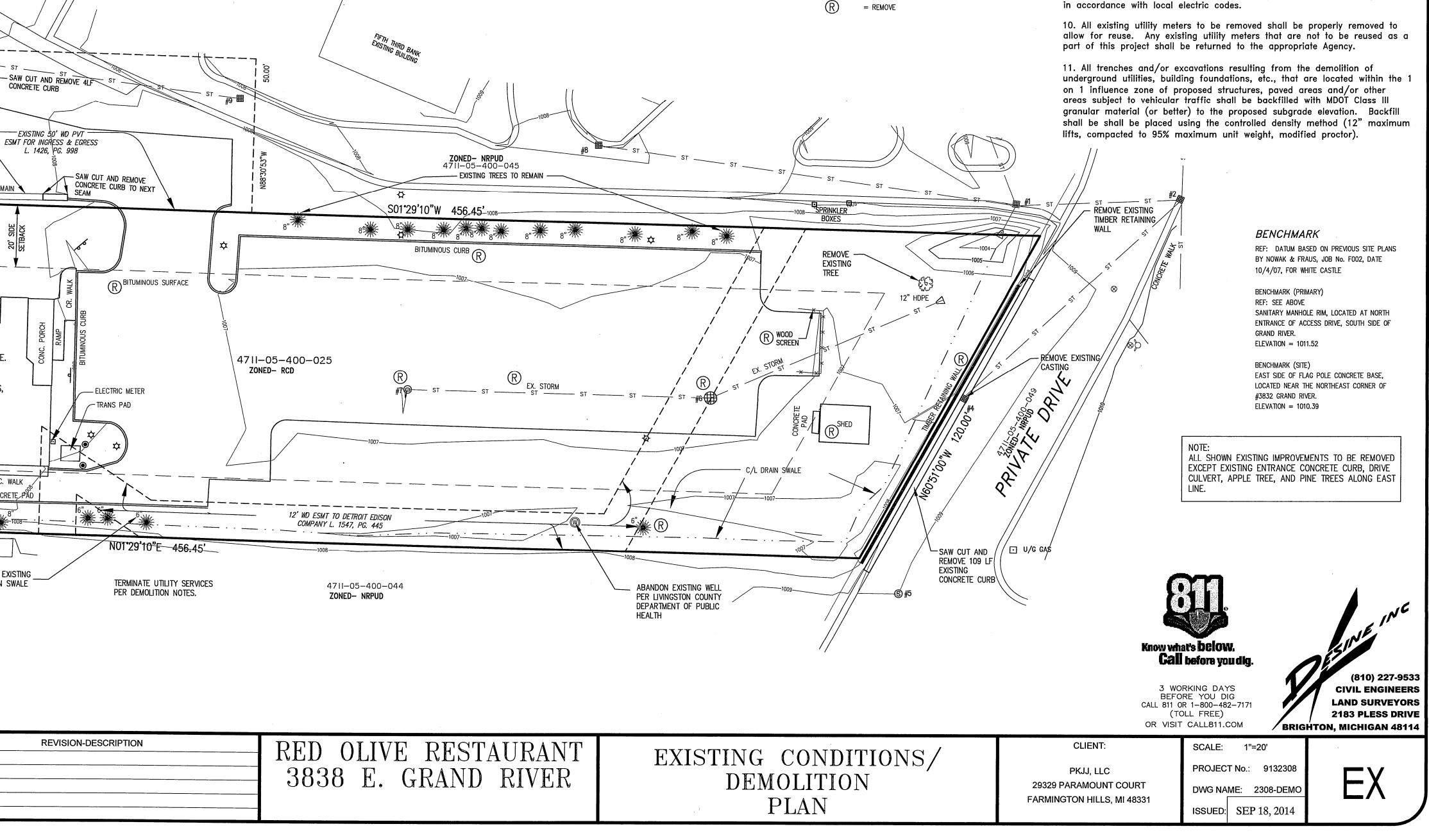
RIM/CENTER 1009.67 INVERTS NOT AVAILABLE

CATCH BASIN #13 RIM/CENTER 1009.26 INVERTS NOT AVAILABLE

SANITARY SEWER MANHOLE #14 RIM/CENTER 1010.68 INVERTS NOT AVAILABLE

NRPUD (Non-residential Planned Unit Development). To the east is the

SOUTHEAST CORNER SECTION 5 T. 2 N., R. 5 E. GENOA TOWNSHIP LIVINGSTON COUNTY MICHIGAN



**REVISION-DESCRIPTION** 

 $\Box$ ά Ο \_\_\_\_\_ OU \_\_\_\_\_ OU \_\_\_\_\_ \_\_\_\_\_ELECTRIC/PHONE/CATV ------**(\***~~

¥

3

-0

0

V

₩\$#

 $\otimes$ 

\_\_\_\_\_

 $\bowtie$ 

D------

(D) 00

\_\_\_\_\_

\_\_\_\_\_ SA \_\_\_\_\_ SA \_\_\_\_\_

\_\_\_\_\_ ST \_\_\_\_\_ ST \_\_\_\_

———— w ——— w

----- GAS ------ GAS ------

- = FENCE (CHAIN LINK UNLESS OTHERWISE STATED)
  - = EX CONCRETE CURB (UNLESS OTHERWISE STATED)
  - (S) 00 = SANITARY SEWER MANHOLE W/IDENTIFIER

= BUSH

LEGEND

= WELL

= SIGN

= BOLLARD

= FLAG POLE

= LIGHT BASE

= STREET LIGHT

= MISC. STRUCTURE (AS LABELED)

= UTILITY MANHOLE (AS LABELED)

= U/G LINES (ELECTRIC/PHONE/CABLE)

= DECIDUOUS TREE W/IDENTIFIER

= CONIFEROUS TREE W/IDENTIFIER

= OVERHEAD UTILITY LINES (ELECTRIC/PHONE/CABLE)

= UTILITY POLE W/GUY WIRE

- = SANITARY SEWER PIPE
- = CLEAN OUT
- = STORM WATER MANHOLE W/IDENTIFIER
- = CATCH BASIN W/IDENTIFIER ⊞00 ⊕00
  - = CONTROL STRUCTURE
  - = FLARED END SECTION
  - = EX STORM WATER DRAINAGE PIPE
  - = HYDRANT
  - = WATER SHUT OFF
  - = WATER VALVE = WATER VALVE BOX
  - = WATER MAIN
  - = GAS SHUT OFF
  - = U/G GAS

  - = Remove

#### DEMOLITION NOTES:

1. The demolition specifications of the Local Municipality are a part of this work. Refer to the General Notes on the project plans for additional requirements.

2. Contractor shall contact the MISS DIG locating system, DIGGERS HOTLINE or other appropriate local underground utility locating Agency, a minimum of three (3) working days prior to performing demolition work. Existing utility information on the project plans may be from information disclosed to this firm by the Utility Companies, Local, County or State Agencies, and/or various other sources. No guarantee is given as to the completeness or accuracy thereof. Prior to construction, locations and depths of all existing utilities (in possible conflict with the proposed improvements) shall be verified in the field.

3. Contractor shall contact the appropriate Agencies to coordinate disconnect and disposition of the electric, gas, phone, cable and other public utilities as necessary prior to performing demolition work.

4. Contractor shall contact the appropriate Agencies to coordinate removal and/or relocation of any at grade, underground and/or overhead public utility lines as necessary prior to performing demolition work.

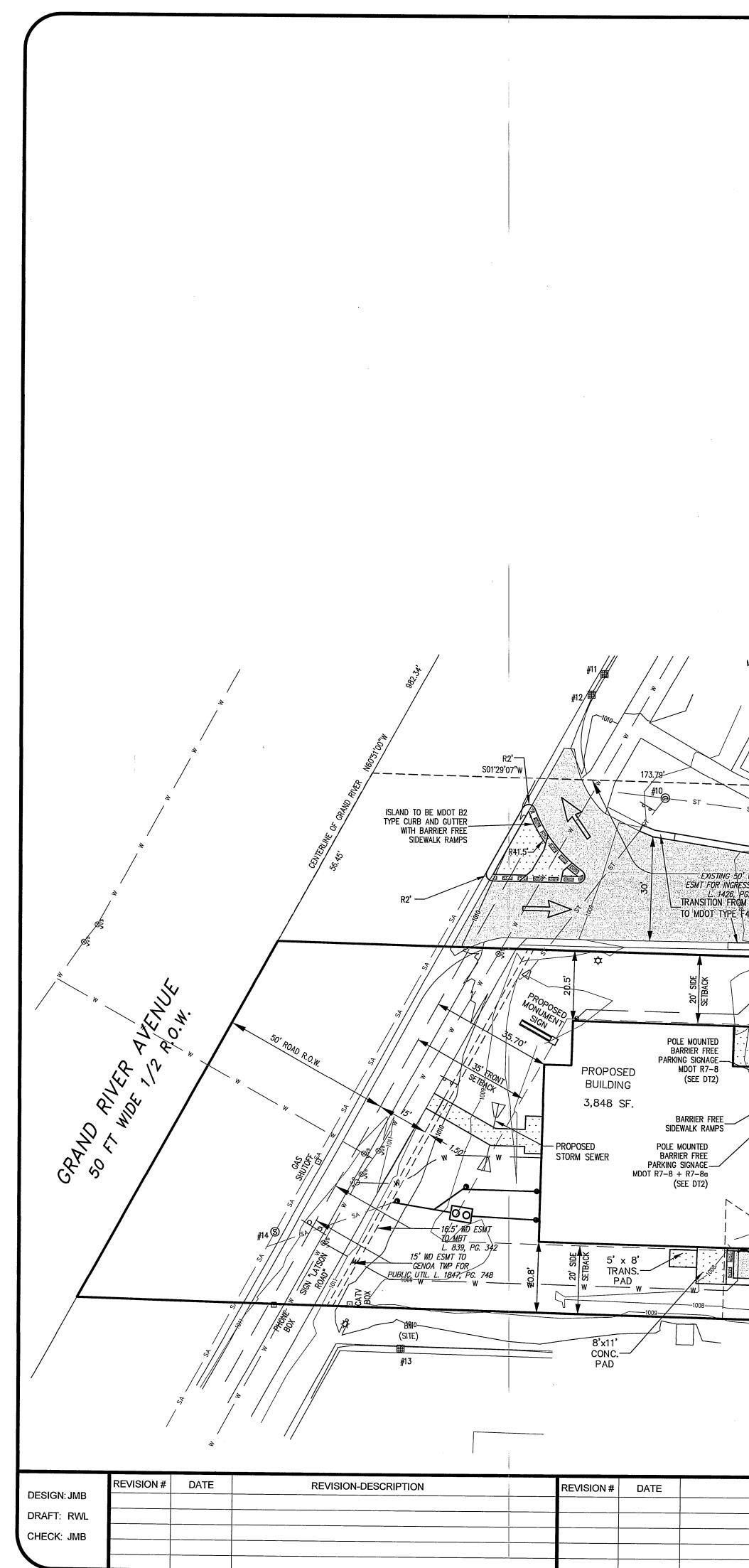
5. Contractor shall recycle and/or dispose of all demolition debris in accordance with the appropriate Local, County, State and Federal regulations.

6. All bituminous and concrete pavement to be removed shall be saw cut at the limits of removal to provide for a clean straight edge for future abutment.

7. All existing water main and sanitary sewer to be removed shall be terminated as indicated on the project plans. Temporary plugs shall be installed in the ends of pipe in accordance with the appropriate Agency and the locations of marked for future connection. Permanent plugs shall be installed in the ends of pipe in accordance with the appropriate Agency. The Contractor shall record the location of all permanent plugs and provide the location information to the appropriate Agency.

8. All existing storm sewer to be removed shall be terminated as indicated on the project plans. Temporary plugs shall be installed in the ends of pipe in accordance with the appropriate Agency and the locations of marked for future connection. Permanent bulkheads shall be installed in the ends of pipe and/or openings in terminating structures in accordance with the appropriate Agency. The Contractor shall record the location of all permanent bulkheads and provide the location information to the appropriate Agency.

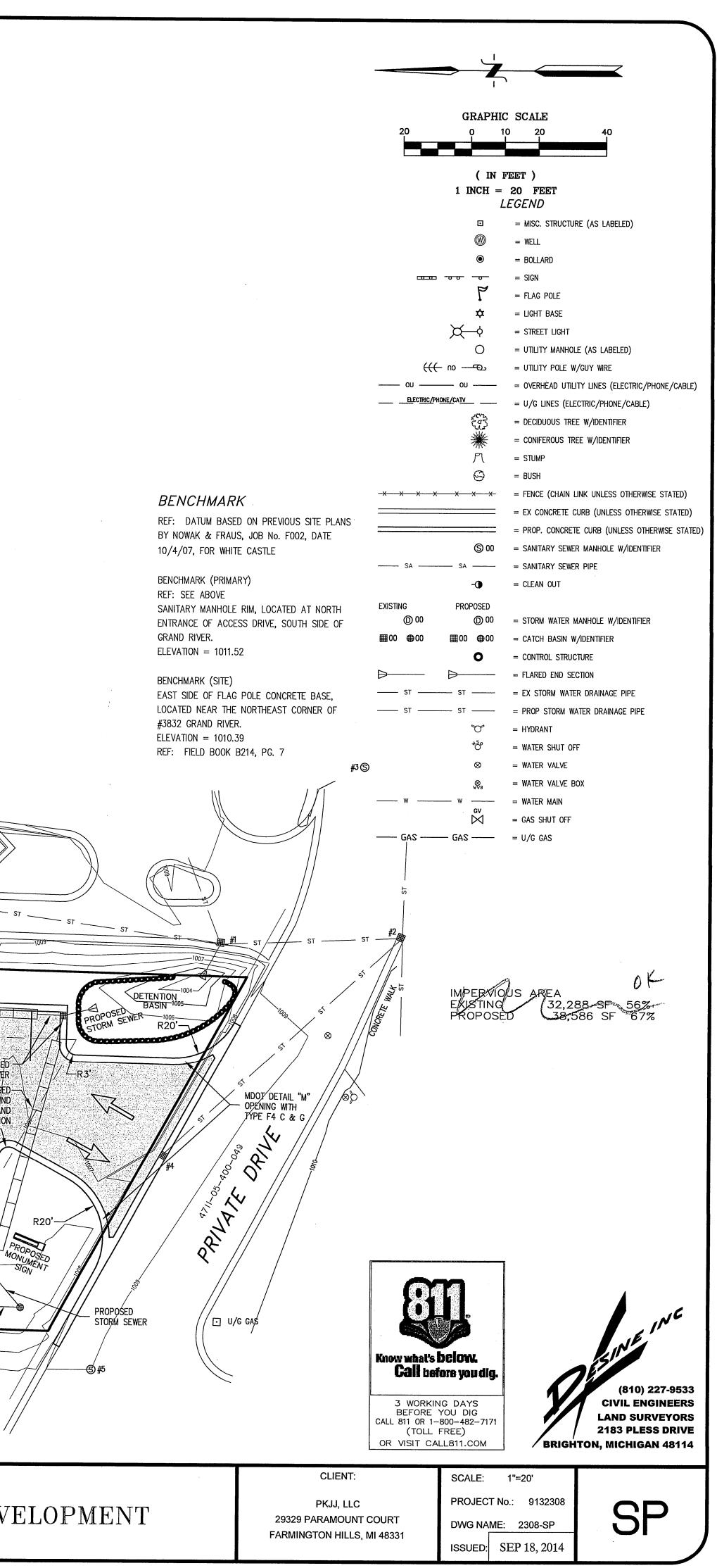
9. All existing light sources to be removed shall have their power cables removed up to the power source or properly terminated for future connection as necessary to allow for construction of the proposed site improvements. Removal and termination of power cables shall be performed in accordance with local electric codes.



.

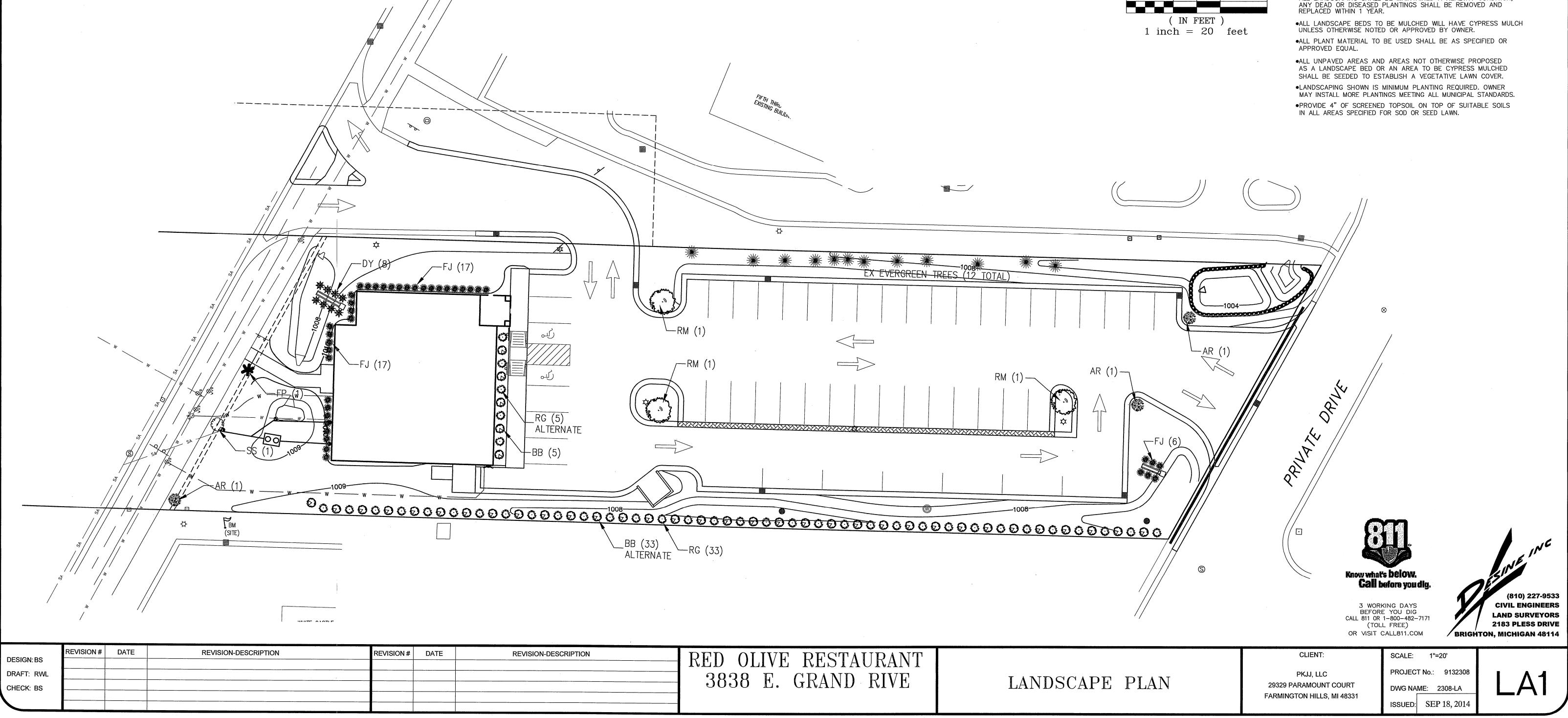
MICHIGAN	. /			
ST ST ST ST	POLE MOUNTED SIGN "RIGHT TURN ONLY"			
WD PVT SS & EGRESS' G. 998 4 EXISTING CURB 4 CURB OVER 10' POLE MOUNTED 'SIGN "EXIT AT REAR"	AND R3-2 (SET DT2)	4711-05-400-045		STSTST
	*	/ DET	OPOSED UNDERGROUND	1008
26' PROPOS STORM	EDSEWER	INFI	ILTRATION	
	R5' PROPOSED UNDERGROUND DETENTION AND INFILITRATION R6 (15) R6 (15) R5' R5' R5' R5' R5' R5' R5' R	9.5' (TYP)		TE CURB & GUTTER (TYP.) PROPOS STORM SEW PROPOS UNDERGROU DETENTION A INFILITRAT R3 109 100 100 1007
10x10 SCREENED DUMPSTER PAD 12 LF MDOT STD PLAN R-30-F DETAIL E2 CURB	4711-05-400-044 MORTAR A 6" DIA. 1.5'(±) LENGTH OF SDR 26 PVC THROUGH WALL AT FLOOR TO CARRY SURFACE RUNOFF	PROPOSED STORM SEWER	PROPOSED STORM/SE 1008 PROPOSED STORM/SE PROPOSED STORM/SE PROPOSED STORM/SE PROPOSED STORM/SE PROPOSED STORM/SE PROPOSED STORM/SE PROPOSED STORM/SE PROPOSED STORM/SE PROPOSED STORM PROPOSED STOR	SED STORM SEWER
REVISION-DESCRIPTION		VE RESTAU Grand R		SITE DEV

•



# SYMBOL LE

			PROPOSED LAND	SCAPE PLANTING LEGEND		1
Ľ	KEY	QUANTITY	BOTANICAL NAME	COMMON NAME	MINIMUM SIZE	ROOT
				NDSCAPE AREA		
· · · · · · · · · · · · · · · · · · ·		l Solo e gate de la colo	DEC	IDUOUS TREES		<del>a di sua sua sua sua sua sua sua sua</del>
	RM	3	Acer rubrum	Red Maple	3" Caliper	B&B
			ORN	AMENTAL TREES		
*	AR 5 Cercis		Cercis canadensis	American Redbud	6' Height	B&B
(in)	FP	9	Pyrus calleryana 'Cleveland Select'	Cleveland Select Flowering Pear	6' Height	B & B
Γ	SS	5	Malus 'Spring Snow'	Spring Snow Crabapple	6' Height	B & B
*			EVER	RGREEN SHRUBS		
*	DY	6	Taxus x media 'Densiformis'	Dense Yew	2' Spread	Container
	FJ	15	Juniperus chinensis 'Pfitzer'	Pfitzer Juniper	2' Spread	Container
	FJ	15	Juniperus chinensis 'Pfitzer'	Pfitzer Juniper	2' Spread	Container
0			DECI	DUOUS SHRUBS		
	BB	5	Euonymus alata 'Compacta'	Dwarf Burning Bush	2' Height	Container
ſ	RG	1	Berberis thunbergii 'Rose Glow'	Rose Glow Barberry	2' Height	Container



REVISION-DESCRIPTION		
	—— RED OLIVE RESTAURANT	
	3838 E. GRAND RIVE	IANDSCA
		LANDSUA

### LANDSCAPING REQUIREMENTS GENOA TOWNSHIP ZONING ORDINANCE (GCD ZONING DISTRICT)

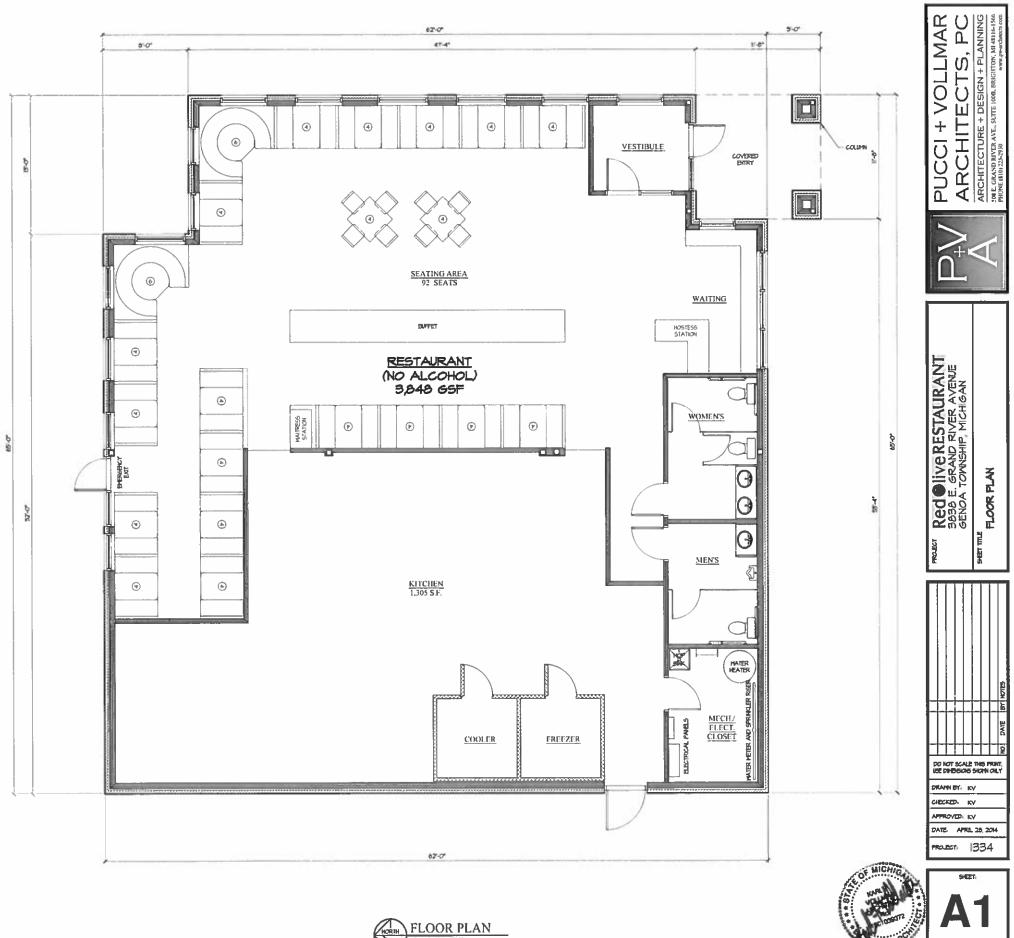
REQUIRED:	PROPOSED:
GREENBELT (NORTH PROPERTY LINE): 20-feet wide and 1 tree per 40 LF CALC: 113 / 40 = 3 trees required	20-foot wide greenbelt 3 trees provided
PARKING AREA PLANTINGS: 1 canopy tree and 100 SF of landscape area per 10 parking spaces. CALC: 49 spaces = 5 trees and 500 SF landscape area	5 trees 500 SF landscape area
BUFFER ZONE "C" PLANTINGS (EAST, WEST AND SOUTH PROPERTY LINES): 10-foot width No berm or wall required 1 canopy tree or evergreen tree or 4 shrubs per each 20 feet along the property line, rounded upward CALC: 780/20 = 39 Canopy or Evergreen trees or 156 shrubs	varies, 10-feet minimum 13 trees provided 116 shrubs provided

SCALE 10 20 40 ()

#### **GENERAL NOTES:** •ALL PLANTING SIZES SHOWN SHALL BE AT TIME OF PLANTING.

•ALL PLANT MATERIAL SHALL BE FREE OF DISEASE AND INSECTS AND SHALL CONFORM TO THE AMERICAN STANDARD FOR NURSERY STOCK OF THE AMERICAN ASSOCIATION OF NURSERYMEN.

•ALL LANDSCAPING SHALL BE MAINTAINED A HEALTHY CONDITION, ANY DEAD OR DISEASED PLANTINGS SHALL BE REMOVED AND REPLACED WITHIN 1 YEAR.



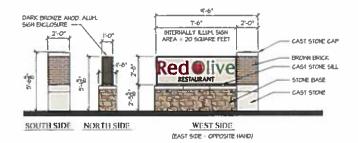




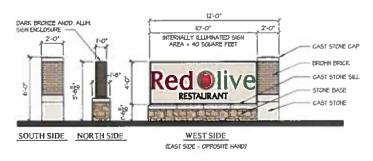
SOUTH ELEVATION (REAR, OR, PARKING LOT FACE)





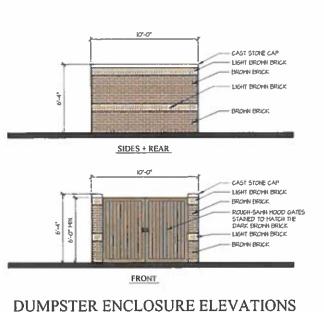


#### SOUTH MONUMENT SIGN ELEVATIONS



#### NORTH MONUMENT SIGN ELEVATIONS





REFER TO CIVIL DRANNES FOR CONSTRUCTION DETAILS! SCALE: 141" + 1-0"



EAST ELEVATION 5CALE: 1/4" + 1'-0"







2911 Dorr Road Brighton, MI 48116 810.227.5225 810.227.3420 fax genoa.org

#### P Summary:

This Executive Summary of the 2013 Zoning Board of Appeals Annual Report is separated into two (2) parts. These parts are the analysis of the report and recommendations based on the analysis. The analysis section of the Executive Summary evaluates the nature of the variance requests and trends that exist in those requests. The recommendations section is based upon the analysis section and board discussion.

2013 Zoning Board of Appeals Annual Report

**Executive Summary** 

#### Analysis:

The following are trends noticed in 2013 for variance requests:

- 1. 50% of the variance requests (14) were on properties in the Lake Resort Residential (LRR) Zoning District.
  - a. 85.7 % were approved (12 requests)
  - b. 14.3% were denied (2 requests)
- 2. 35.7% of the variance requests (10) were for single family additions or new construction.
  - a. 90% of those requests (9) were in the LRR zoning district.
  - b. 100% were approved
- 3. 17.9% of the variance requests (5) were for detached accessory buildings.
  - a. 20% of those requests (1) was in the LRR zoning district and was approved.
  - b. 80% of those requests (4) were denied.
- 4. 21.4% of the variance requests (6) were for signs.
  - a. 83.3% of the variance requests (5) were approved.
    - b. 16.7% of the variance requests (1) were denied.
- 5. The number of variance requests were consistent with 2012 and slightly above the five (5) year average, but down overall in the past ten (10) years and below the ten (10) year average:

<u>2013</u>	<u>2012</u>	<u>2011</u>	<u>2010</u>	<u>2009</u>	<u>2008</u>	<u>2007</u>	<u>2006</u>	<u>2005</u>	<u>2004</u>
28	29	25	28	20	21	39	39	48	54
Five (5	) Year A	verage:	26						
Ten (1	0) Year A	Average:	33.1						
		-							

#### **Recommendations:**

The following are recommendations by the Zoning Board of Appeals based upon analysis and board discussion:

1. <u>Reduce the Required Front Yard Setback in the Lake Resort Residential (LRR) District</u> Several variance requests are considered by the Zoning Board of Appeals due to a reduced building envelope caused by the varying nature of the required shoreline setback and smaller lot sizes. The current front yard setback in the LRR district is 35'

#### SUPERVISOR

Gary T. McCririe

**CLERK** Paulette A. Skolarus

# TREASURER

Robin L. Hunt

MANAGER Michael C. Archinal

#### TRUSTEES

H. James Mortensen Jean W. Ledford Todd W. Smith Linda Rowell despite there being a vast number of properties which do not conform to this requirement. The main concerns the Board of Appeals considers when addressing these types of requests are the ability of the applicant to provide sufficient off street parking in the front yard. This is determined by ensuring the applicant has enough space for two parking spaces (90 Degree parking 9' x 18'). Due to this we believe that allowing for a smaller front yard setback requirement of 18', or allowing for some variation between the front and side yard setback to allow side entry garages (i.e. 10' front yard setback if the applicant provides a side entry garage and can maintain an 18' side yard setback to allow for sufficient off street vehicle parking.) would sufficiently increase the building envelope for parcels in the LRR district and reduce the number of variances which are granted.

2. <u>Use a Single Lot Size for Exceptions from Maximum Size and Height Requirements</u> for Detached Accessory Buildings

The Zoning Ordinance in section 11.04.01(h) & (j) has requirements for maximum size and height of detached accessory buildings. These sections of the Zoning Ordinance also have exceptions for these requirements for conforming lots in the Country Estate (CE), Rural Residential (RR) and Agricultural (AG) zoning districts. The language is as follows:

- a. 11.04.01(h): Maximum Size: The combined total of all accessory buildings in any residential district shall be a maximum of nine hundred (900) square feet in area for lots less than two (2) acres and one thousand two hundred (1200) square feet in area for lots equal to or greater than two (2) acres.
   Accessory buildings and structures located on conforming lots in Agricultural and Country Estates Districts shall not be limited by size, provided all required setback are met.
- b. 11.04.01(j): Maximum, Height: The maximum building height of any detached accessory building shall be fourteen (14) feet (see Article 25 for calculation of building height), except as follows:
  (1) Antenna heights may be as noted in Section 11.04.06
  (2) Accessory buildings on conforming lots in the Agricultural, Country Estate Districts and Rural Residential districts may exceed the maximum height restrictions for principal buildings by up to fifteen (15) feet.

In these provisions the requirement that the parcel be a "conforming lot" creates a situation where there can be inconsistencies. For example a property owner could have a five (5) acre parcel zoned CE (5 acre minimum lot size) and take advantage of the height and size exceptions, but if an adjacent property owner had a five (5) acre parcel zoned AG (10 acre minimum lot size) they would not be able to take advantage of height and size exceptions. The same example could be used for parcels less than five (5) acres in the CE district when height exceptions are allowed in the RR district (2 acre minimum lot size). This provision allows for a zoning district which is smaller and intended to be less rural to take advantage of size bonuses which are more characteristic of larger more rural uses, but due to a non-conforming parcel size (which may be the same as the less rural) the larger, more rural zoning districts are prohibited from taking advantage of the exception.

In order to remedy this we propose the following:

- a. In 11.04.01(h), change the exception to, "Accessory buildings and structures located in Agricultural and Country Estate Districts on lots of five (5) acres or greater shall not be limited by size provided all required setbacks are met." This maintains the intended requirement that in order to take advantage of the exception you need to have at least five (5) acres (minimum parcel size in the CE district) and would allow for non-conforming lots in the AG district which are five (5) acres or greater to take advantage of the exception.
- b. In 11.04.01(j), change the exception to, "Accessory buildings on lots of two (2) acres or greater within the Agricultural, Country Estate Districts and Rural Residential districts may exceed the maximum height restrictions for principal buildings by up to fifteen (15) feet." This change would maintain the intended requirement that in order to take advantage of the height exception you need to have at least two (2) acres (minimum parcel size in the RR district) and would allow for non-conforming lots in the AG and CE district which are two (2) acres or greater to take advantage of the exception.
- 3. <u>Consider Revising the Application Fees for the Zoning Board of Appeals</u> The current application fees for the ZBA are \$125 for residential applications and \$300 for commercial applications. Table 1 depicts the application fees for our neighboring communities. Based on this the ZBA feels that the Township Board should consider increasing the application fees to bring us closer to other communities which are immediately adjacent to us and the further recover some of the costs associated with the Zoning Board of Appeals.

Table 1 - ZBA Fees In Adjacent							
Communities							
	Residential	Commercial					
Municipality	Variance	Variance	Other				
Brighton Township	\$1,150.00	\$1,150.00	\$1,300.00 road				
Hamburg Township	\$325.00	\$325.00	\$200.00 per rehearing				
Hartland Township	\$700.00	\$700.00					
			\$935.00 if special				
Green Oak Township	\$300.00	\$750.00	meeting				
Putnam Township	\$600.00	\$600.00	\$1.000.00 escrow				
Oceola Township	\$100.00	\$300.00					
			Multiple residences				
City of Brighton	\$150.00	\$450.00	\$450.00				
City of Howell	\$100.00	\$150.00					
Genoa Township	\$125.00	\$300.00					



2911 Dorr Road Brighton, MI 48116 810.227.5225 810.227.3420 fax genoa.org

# 2013 Zoning Board of Appeals Annual Report

#### Summary:

The purpose of the Zoning Board of Appeals (ZBA) Annual report is to summarize and identify the activities completed by the ZBA over the calendar year. Identifying the number and types of variances that were granted over the year can provide guidance to the Planning Commission and Township Board of Trustees when making future land use decisions. The primary activities that were handled by the Zoning Board of Appeals in 2013 were hearing variance requests and drafting and adopting Rules of Procedure.

#### Variances

During 2013 the Zoning Board of Appeals heard twenty-eight (28) requests for variances. These can be broken down as follows:

- 28 Total Variance Requests
  - o 21 Approved, 6 Denied, 1 Variance Not Required
- 13 Variance on Properties with Lake Frontage
  - 12 Approved, 1 Denied
- Breakdown by Type
  - 6: New Single Family Homes
    - 6 Approved, 0 Denied
    - 5 Lake Front
  - o 4: Residential Addition
    - 4 Approved. 0 Denied
    - 4 Lake Front
  - 5: Detached Accessory Buildings
    - 1 Approved, 4 Denied
    - 1 Lake Front
    - 2: Commercial Additions
      - 2 Approved, 0 Denied
  - o 6: Signs

0

- 5 Approved, 1 Denied
- o 1: Fence
  - 1 Variance Not Needed
- o 2: Improvements to Non-Conforming Structure in Excess of 10%
  - 1 Approved, 1 Denied (Same property)
  - 2 Lake Front
- o 2: Decks
  - 2 Approved, 0 Denied
  - 1 Lake Front

Please see attached case summaries for more information about specific cases.

#### **Rules of Procedure**

The purpose of the rules of procedure is similar to the Planning Commission By-laws. They establish guidelines for the procedural aspects of the ZBA including membership, election of officers, public hearing rules, responsibilities of township staff and members of the ZBA and they establish guidelines for handling conflict of interest. This document was adopted in January of 2014 and is available for review.

#### SUPERVISOR

Gary T. McCririe

#### CLERK

Paulette A. Skolarus

#### TREASURER

Robin L. Hunt

MANAGER

Michael C. Archinal

#### TRUSTEES

H. James Mortensen Jean W. Ledford Todd W. Smith Linda Rowell

### 2013 ZBA Case Summaries

#### **JANUARY**

Variance: 1 Case: 13-01 Applicant Name: Christian and Damian Karch Address: 5400 Brady Road Type of Variance: Construction of a detached accessory building in front yard Lakefront: No Decision: Denied Why? Conditions? Ample room on the lot; no practical difficulty.

Variance: 2
Case: 13-02
Applicant Name: Champion Buick GMC
Address: 7885 W. Grand River
Type of Variance: Front yard variance to construct an addition to a non-conforming building
Lakefront: No
Decision: Approved
Why? Conditions? Variance of 13.7 feet with a Grand River side setback of 56.3 feet granted. The finding of fact is the building was non-conforming after the Zoning Ordinance changed.
Variance: 3

Case: 13-03 Applicant Name: Genoa Charter Township Address: 2911 Dorr Road Type of Variance: Sign Lakefront: No Decision: Approved Why? Conditions? An 8-foot variance with a 14 foot height and a 257 foot area variance amount for a sign area of 329 feet. The finding of fact is the configuration of the property and the ability to not be able to place a sign on the exit ramp.

Variance: 4 Case: 13-04 Applicant Name: Blair Bowman Address: 4252 Highcrest Type of Variance: Front yard and waterfront Lakefront: Yes Decision: Approved Why? Conditions? Front yard variance of 15 feet with a setback of 20 feet and a waterfront variance of 2 feet with a setback of 73 feet. The finding of fact is the topography and conditions of the lot. Variance: 5 Case: 12-27 Applicant Name: Joe Aguis Address: 5311 Brighton Road Type of Variance: Sign variance Lakefront: No Decision: Approved Why? Conditions? A 1-foot variance for a 7-foot-tall sign. The finding of fact is the sight distance and visibility from the road.

#### **FEBRUARY**

Variance: 6 Case: 13-06 Applicant Name: Angela Nieves-Valentine Address: 3837 E. Coon Lake Road Type of Variance: Height variance for a fence Lakefront: No Decision: Variance not needed Why? Conditions? The ZBA interprets the fence is built in the side yard.

#### MARCH

Variance: 7 Case: 13-05 Applicant Name: Brett Gierak Address: 921 Sunrise Park Type of Variance: Side and rear yard variance for an addition Lakefront: Yes Decision: Approved Why? Conditions? The finding of fact is the lack of zoning predated the construction of the house. The practical difficulty is due to the location of the utility lines and the sewer line.

Variance: 8 Case: 13-07 Applicant Name: Charles Horan Address: 1828 Hughes Road Type of Variance: Front, waterfront and side yard variance to construct a garage addition and a second story addition Lakefront: Yes Decision: Approved

**Why? Conditions?** Allowed to construct a second story that will match the existing footprint with a 4-foot-4-inch side yard extension. Conditions: Must remove the garage from the plans and the addition must have gutters and downspouts. The finding of the fact is the narrowness of the lot and pre-existing house where it is built in regards to the current zoning.

<u>April</u>

Variance: 9 Case: 13-08 Applicant Name: Champion Buick Address: 7885 W. Grand River Type of Variance: Sign

Lakefront: No

Decision: Approved

**Why? Conditions?** Additional sign allowed with the square footage being less than two allowed per the Township Ordinance. The practical difficulty is it will improve the visibility and sign distance of the site. Conditioned upon the following:

1. The drawings provided indicate that the "Champion" and "Certified Service" signs will be channel letters and the "Buick GMC" sign will be a unibody sign. The letters themselves will be black or white in color.

2. The plans indicate that the signs require circuits and will be lit.

3. The wall signs will be allowed to project up to 1-foot beyond the face of the wall.

Variance: 10 Case: 13-10 Applicant Name: Jeff Gontarski Address: 4401 Filbert Type of Variance: Front yard variance to build a new home Lakefront: Yes **Decision:** Approved Why? Conditions? Front yard variance of 25 feet with a setback of 10 feet approved. Conditioned upon the home being guttered. The practical difficulty is the topography of the land.

Variance: 11 Case: 13-11 Applicant Name: Art Van Furniture Address: 4101 E. Grand River Type of Variance: Sign Lakefront: No Decision: Denied Why? Conditions? No practical difficulty.

#### <u>MAY</u>

Variance: 12
Case: 13-09
Applicant Name: Leo and Karen Mancini
Address: 4057 Homestead Road
Type of Variance: Two side yard variances to construct an attached garage
Lakefront: Yes
Decision: Approved
Why? Conditions? Given a 5-foot-6-inch variance on both sides with a 4-foot-6-inch setback on both sides. Conditioned upon the garage being guttered. The practical difficulty is the narrowness of the lot.

Variance: 13 Case: 13-12 Applicant Name: Robert Morrison Address: 3699 Nixon Road Type of Variance: Pole barn on a vacant lot Lakefront: No Decision: Denied Why? Conditions? No practical difficulty.

#### JUNE

Variance: 14 Case: 13-13 Applicant Name: Curt Brown Address: 4010 Homestead

**Type of Variance:** Front yard variance and a waterfront variances to replace an existing garage **Lakefront:** Yes

Decision: Approved

**Why? Conditions?** Given a 25-foot shoreline variance with a 15-foot setback, front yard variance of 27 feet with an 8-foot setback, an accessory building size variance of 442 feet from the 900 feet allowed and an accessory building height variance of 6-foot-6-inches from the 14 feet allowed. Conditioned upon the structure being guttered and having downspouts and any grading issues should be addressed and satisfactorily dealt with by the petitioner. The practical difficulty is the topography of the lot and the difficulty to construct on the lot.

Variance: 15

Case: 13-15 Applicant Name: Ronald Socia Address: 3950 Highcrest Drive

**Type of Variance:** Home improvements/modernization to non-conforming structures in excess of 10% of its replacement value

Lakefront: Yes

Decision: Approved

**Why? Conditions?** Can make improvements and modifications on the interior and exterior of the home to a nonconforming structure. Conditioned upon the structures including gutters and downspouts, no improvements shall be made to increase the footprint or height of the structures and the structure shall not be used as rentals. The practical difficulty is the uniqueness of the property.

Variance: 16 Case: 13-16 Applicant Name: Janine and James Exline Address: 4009 Highcrest Drive Type of Variance: Side yard Lakefront: Yes Decision: Approved

**Why? Conditions?** Given a 2.25-foot side yard setback with a 2.75-foot variance and an 8.15-foot setback on the west side with a 1.85-foot variance. Conditioned upon the structure including gutters and

downspouts. The practical difficulty is the narrowness of the lot and the continuing narrowness toward the road side.

#### <u>JULY</u>

Variance: 17 Case: 13-17 Applicant Name: Thomas and Diana Fleming Address: 4049 Homestead Type of Variance: Side yard Lakefront: Yes Decision: Approved

**Why? Conditions?** Approved a side yard setback variance of 5 feet and a waterfront setback variance of 16.5 feet for the construction of a new home. Conditions placed on the approval are that the structure is to have gutters and downspouts installed and that any grading and drainage issues should be addressed and satisfactorily dealt with by the petitioner. The practical difficulty is the topography and narrowness of the lot.

#### Variance: 18

Case: 13-18

Applicant Name: Mary Dean and Jeff Barringer

Address: 5359 Wildwood Drive

**Type of Variance:** Front yard setback variance and a water front setback variance for the construction of a single family home

Lakefront: Yes

Decision: Approved

**Why? Conditions?** Approved a 19.9 foot front yard setback variance and a 17.7-foot waterfront setback variance for the construction of a new home. Based on the practical difficulty of a small building envelope and the narrowness of the platted subdivision. Conditioned upon the structure having gutters and downspouts, grading or drainage issues should be addressed and satisfactorily dealt with by the petitioner. If there is damage to the fence and arborvitae plants, they are to be replaced by the expense of the petitioner.

#### <u>AUGUST</u>

Variance: 19 Case: 13-19 Applicant Name: Bob Maxey Ford Address: 2798 E. Grand River Type of Variance: Front yard setback and parking lot Lakefront: No Decision: Approved

**Why? Conditions?** Approved a front yard setback variance of 5 feet and parking lot variance of 7 feet on the rear property line based on the following finding of facts:

 Strict compliance with the front yard setback requirement would limit the ability of the property owner to construct an addition which maintains a consistent front building line with the existing main building;
 The area within the rear lot line parking lot setback is already developed as a parking area and the proposed 6-foot masonry screening wall will adequately mitigate the impact the proposed changes to the site plan will have on the adjacent residential properties;

3. The need for the variance is not self-created;

4. According to the Planner's Report, the proposed variance will not impair public safety or welfare;

5. There will be little if any impact on the surrounding neighborhood. The front yard variance will provide for a consistent appearance on the Grand River corridor and the proposed 6-foot masonry screening wall will mitigate the impacts of the extended parking lot.

Variance: 20 Case: 13-20 Applicant Name: Zion Restoration Address: 6518 Catalpa Type of Variance: Side yard for an addition Lakefront: No Decision: Approved

**Why? Conditions?** Approved a 14-foot side yard variance due to the addition having little impact on the adjacent properties. The addition will be the same distance from the side property line as the attached garage.

The hardship is the property is zoned LDR (Low Density Residential) and was created under less strict zoning requirements. The lot size and building were made non-conforming by the current zoning requirements. The pie shaped lot has limitations. The variance is not self-created. Conditioned upon the home and garage being guttered.

#### Variance: 21

Case: 13-21

Applicant Name: Thomas and Donna Phelps

Address: 4470 Clifford Road

Type of Variance: Side yard setback and deck extension

Lakefront: Yes

Decision: Approved

**Why? Conditions?** Approved a 2-foot side yard variance and a 3-foot variance from the rear distance line. The Finding of Fact is the side yard variance will comply with the current building and is not self-created. The proposed deck will reduce the non-conformity of the deck.

#### **SEPTEMBER**

Variance: 22 Case: 13-23 Applicant Name: Charles Denning Address: Parcel ID 4711-10-301-029 on East Grand River Type of Variance: Add a carport to property without a principle building Lakefront: No Decision: Denied Why? Conditions? ZBA based decision on the finding of fact that there is no allowance for additional structures on properties without principle buildings.

Variance: 23 Case: 13-24 Applicant Name: Bob Maxey Ford Address: 2798 E. Grand River **Type of Variance:** To increase allowable wall sign square footage from 150 square feet to 169 square feet and to install two (2) additional walls signs which will exceed the maximum number of allowable wall signs by three (3) for a total of five (5) wall signs on the building

#### Lakefront: No

#### Decision: Approved

**Why? Conditions?** Approved a variance of 19 square feet of allowable wall sign area and for two additional wall signs with the finding of fact that the length of the building and the speed of traffic on Grand River Avenue requires additional signage to safely guide traffic in and out of the property.

Variance: 24

Case: 13-25

Applicant Name: Jane and Randy Evans

Address: 4444 Glen Eagles Court

**Type of Variance:** Variance from the deck setback requirement between condominium units to extend an existing deck

Lakefront: No

Decision: Approved

**Why? Conditions?** Given a 4-foot variance to extend a deck which is located between two condominium units based on the findings of fact that the condominium was built in 1996 and at the time did not meet the standard set forth in Section 11.04.02(b), the need for the variance was not self-created by the applicant, the layout and design of the building created a need for the variance. Granting this variance will make the property consistent with other properties in the area.

#### **OCTOBER**

Variance: 25

Case: 13-27

Applicant Name: Robert Socia

Address: 3950 Highcrest

**Type of Variance:** Wanted modification of the variance granted on June 18, 2013 in order to remove the condition that limits the applicant's ability to increase the height of the structure **Lakefront:** Yes

Decision: Denied

**Why? Conditions?** ZBA denied request due to the existing condition stipulated in prior approval on June 18, 2013 for case #13-15 which limited the applicant's ability to increase the height of the structure.

#### **NOVEMBER**

Variance: 26 Case: 13-26 Applicant Name: Oren and Jill Lane Address: 623 Sunrise Park

**Type of Variance:** Both side yard setbacks, the front yard setback, the shoreline setback, and the maximum building height

Lakefront: Yes

Decision: Approved

**Why? Conditions?** Given a front yard variance of 25 feet with a 10-foot setback, 3-foot variance on both sides with 7-foot setback on both sides, 2-foot height variance and a 4-foot waterfront variance.

Conditioned upon the new home having gutters with downspouts. The finding of fact is the narrowness of the lot; the variances are not self-created and the topography of the lot.

#### DECEMBER

Variance: 27 Case: 13-28 Applicant Name: Steve Gronow Address: 3800 Chilson Road Type of Variance: Maximum allowable size of a detached accessory building Lakefront: No Decision: Denied Why? Conditions? No finding of practical difficulty

Variance: 28

Case: 13-29

Applicant Name: Steve Schenck

**Address:** 4072 E. Grand River; other street addresses at this property include: 4050, 4072, 4080, 4084, 4092, 4096, 4104, 4116, 4128, 4132, 4140, 4144, 4148, and 4160.

**Type of Variance:** Temporary sign and exceed time sign is allowed and number of time sit is used.

Lakefront: No

Decision: Approved

**Why? Conditions?** The finding of fact is that the location of this is a busy location where traffic is very fast. So those passing cannot see the services advertised. It is a seasonal business and therefore, very limited. This does not injure or affect the safety or welfare of the public or neighborhood.

#### GENOA CHARTER TOWNSHIP PLANNING COMMISSION PUBLIC HEARING OCTOBER 27, 2014 6:30 P.M. MINUTES

<u>CALL TO ORDER</u>: The meeting of the Genoa Township Planning Commission was called to order at 6:32 p.m. Present were Chairman Doug Brown, Eric Rauch, Barbara Figurski, James Mortensen, Chris Grajek, Diana Lowe, and John McManus. Also present was Kelly VanMarter, Township Community Development Director; Brian Borden of LSL; Gary Markstrom of Tetra Tech; and Deputy Chief Michael Evans of the Brighton Area Fire Authority.

PLEDGE OF ALLEGIANCE: The Pledge of Allegiance was recited.

<u>APPROVAL OF AGENDA:</u> Barbara Figurski moved to approve the agenda. The motion was supported by Diana Lowe. **Motion carried unanimously.** 

<u>CALL TO THE PUBLIC:</u> A call was made to the public with no response. (*Note: The Board reserves the right to not begin new business after 10:00 p.m.*)

**OPEN PUBLIC HEARING #1**... Review of site plan, special use, and environmental impact assessment for proposed 86-bed student housing apartments, located on the south side of Grand River Avenue and east side of Grand Oaks Drive, at 3750 Cleary Drive, Howell, Michigan 48443, parcel # 4711-05-400-062. The request is petitioned by Cleary University.

Brent LaVanway of Boss Engineering, Allan Price of University Housing Solutions and Gary Bachman of Cleary University addressed the Planning Commission.

The current plans are to service the proposed building with gravity sanitary sewer. The county drain is an extension of the Walmart facility. The water will be discharged into that county drain. The Drain Commission will allow the discharge into that storm sewer.

Mr. Price reviewed proposed materials with the Planning Commission.

Jim Mortensen inquired as to why an elevator was not included in the plan. It is cost prohibitive for a three story building. There are no renderings of unit interiors. Mr. Price gave a description of what they would contain. Gary Markstrom indicated grease traps are not needed.

Brian Borden reviewed his letter of October 22, 2014. A third story is not typically permitted in this District, but falls under the exception due to it being an educational facility. The parking lot should be viewed as shared parking or a rebuild of an existing lot. Therefore, that provision of his letter should be stricken. The ordinance would

#### 10-27-14 Unapproved Minutes

require 58 spaces and the plans call for 83 spaces. He does not believe this is an issue. As it relates to landscaping, he believes if there are deficiencies otherwise in the landscaping, that be beefed up elsewhere such as the Grand River frontage. Brian Borden discussed the proposed new building. The Master Plan requires "high quality" architecture for new buildings. He thinks the design of the building is nice. The material and design standards were discussed. The two predominant materials are split face CMU and efis. These two items exceed the maximum allowances in the ordinance.

Mr. Bachman explained that the building materials were taken into account when setting a budget for a building that could be affordable to the students. He indicated the building will be located at the back of the property and not easily viewable. The tree line has a swath already cut through it where the county drain easement is. Trees/vegetation was discussed.

Gary Markstrom addressed his letters of October 10, 2014 and October 22, 2014. He will discuss how to accomplish looping the water main when he meets with them on Wednesday, October 29<sup>th</sup>.

The second building will be added in two or three years, dependent upon enrollment growth and ability to finance it.

Deputy Fire Chief Mike Evans addressed the Planning Commission regarding his letter of October 21, 2014. There is a challenge locating the 50' turning radius required by their heavy equipment, specifically a ladder truck. The petitioner agrees to do what Mike Evans suggests in order to allow for ingress/egress of emergency vehicles.

The memo dated October 17, 2014 from Kelly VanMarter regarding REU's was addressed.

Campus police are not anticipated at this time. There are no hazardous materials stored at the University.

The environmental impact statement was addressed. Section I should be amended to state 84 student beds and 2 student advisors.

A call to the public was made with no response.

Once the second building is built, the storm water basin will need to be expanded slightly. The basin will be a dry bottom basin.

The building will be owned by Student Housing and the land will continue to be owned by the University.

#### Planning Commission disposition of petition

- A. Recommendation of Special Use
- B. Recommendation of Environmental Impact Assessment (10-16-14)
- C. Recommendation of Site Plan (10-16-14)

**Motion** by James Mortensen to recommend to the Township Board approval of the special use permit to allow Cleary University to build a residential hall on campus, subject to:

- 1. The Planning Commission finds this proposed use is consistent with the township ordinance and is compatible with the existing use of the property and the neighboring properties to the south, east, and west;
- 2. Any removal of the woods to the south and west of the proposed site of the residential hall will require approval of the Township;
- 3. This recommendation applies only for use of university housing as residences for students or faculty and is limited to 86 beds;
- 4. Cleary University will work with Township Staff to see if there's compliance elsewhere on the site regarding landscaping and will comply with staff recommendations regarding that;
- 5. This is conditioned upon approval of the site plan and environmental impact assessment stated by the Township Board related to this proposal.

Support by Barbara Figurski. Motion carried unanimously.

**Motion** by Barbara Figurski that the environmental impact assessment dated 10/16/14 be approved with the change in subsection I changing it from 84 to 86 and conditioned upon approval of the special use permit and site plan. Support by Diana Lowe. **Motion carried unanimously.** 

**Motion** by James Mortensen to recommend to the Township Board approval of the site plan for a residential building on Cleary University dated 10/16/14, subject to:

- This approval applies only to the first building and not to the second building. However in the event the second building is brought forward, the applicant should be aware that higher level building materials may be required and/or additional screening for the property to the south may be required;
- This recommendation is conditioned upon the applicant satisfying requirements of the Township engineer in his letter of 10/22/14 and the Brighton Fire Area Authority in their letter of 10/21/14;
- 3. This is conditioned upon approval of the environmental impact assessment and special use permit.

Support by Barbara Figurski. Motion carried unanimously.

#### Administrative Business:

- Staff report. Kelly VanMarter gave a staff report.
- Approval of October 14, 2014 Planning Commission meeting minutes. **Motion** by Barbara Figurski to approve the minutes of October 14, 2014. Support by Diana Lowe. **Motion carried unanimously.**
- Member discussion. None.
- Adjournment. **Motion** by Barbara Figurski to adjourn. Support by Diana Lowe. **Motion carried unanimously. Meeting adjourned at 7:54 p.m.**